#### **Public Document Pack**



## STRATEGIC PLANNING COMMITTEE AGENDA

7.00 pm Thursday Council Chamber - 7 December 2023 Town Hall

Members 7 Quorum 3

**COUNCILLORS:** 

Conservative Group (3)

Ray Best John Crowder Dilip Patel Havering Residents' Group
(3)

Laurance Garrard (Chairman) Reg Whitney (Vice-Chair) Bryan Vincent Labour Group (1)

Jane Keane

For information about the meeting please contact:
Taiwo Adeoye - 01708 433079
taiwo.adeoye@onesource.co.uk

To register to speak at the meeting please call 01708 433100 before Tuesday 5 December 2023

Under the Committee Procedure Rules within the Council's Constitution the Chairman of the meeting may exercise the powers conferred upon the Mayor in relation to the conduct of full Council meetings. As such, should any member of the public interrupt proceedings, the Chairman will warn the person concerned. If they continue to interrupt, the Chairman will order their removal from the meeting room and may adjourn the meeting while this takes place.

Excessive noise and talking should also be kept to a minimum whilst the meeting is in progress in order that the scheduled business may proceed as planned.

## Protocol for members of the public wishing to report on meetings of the London Borough of Havering

Members of the public are entitled to report on meetings of Council, Committees and Cabinet, except in circumstances where the public have been excluded as permitted by law.

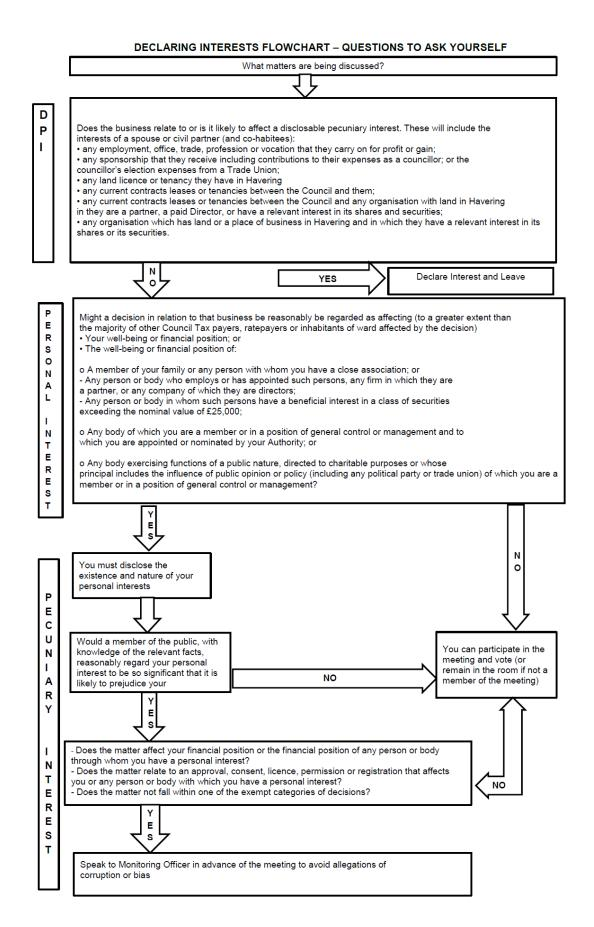
#### Reporting means: -

- filming, photographing or making an audio recording of the proceedings of the meeting;
- using any other means for enabling persons not present to see or hear proceedings at a meeting as it takes place or later; or
- reporting or providing commentary on proceedings at a meeting, orally or in writing, so
  that the report or commentary is available as the meeting takes place or later if the
  person is not present.

Anyone present at a meeting as it takes place is not permitted to carry out an oral commentary or report. This is to prevent the business of the meeting being disrupted.

Anyone attending a meeting is asked to advise Democratic Services staff on 01708 433076 that they wish to report on the meeting and how they wish to do so. This is to enable employees to guide anyone choosing to report on proceedings to an appropriate place from which to be able to report effectively.

Members of the public are asked to remain seated throughout the meeting as standing up and walking around could distract from the business in hand.



#### **AGENDA ITEMS**

#### 1 CHAIRMAN'S ANNOUNCEMENTS

The Chairman will make his announcements.

#### **Applications for Decision**

I would like to remind members of the public that Councillors have to make decisions on planning applications strictly in accordance with planning principles.

I would also like to remind members of the public that decisions may not always be popular, but they should respect the need for Councillors to take decisions that will stand up to external scrutiny or accountability.

## 2 APOLOGIES FOR ABSENCE AND ANNOUNCEMENT OF SUBSTITUTE MEMBERS

(if any) - receive.

#### 3 DISCLOSURE OF INTERESTS

Members are invited to disclose any interest in any of the items on the agenda at this point in the meeting.

Members may still disclose any interest in an item at any time prior to the consideration of the matter.

#### **4 MINUTES** (Pages 7 - 10)

To approve as a correct record the minutes of the meeting of the Committee held on 28 September 2023 and to authorise the Chairman to sign them.

#### **5 DEVELOPMENT PRESENTATIONS** (Pages 11 - 12)

Report attached

## 6 W0073.23 - RAINHAM LODGE FARM, BERWICK POND ROAD, UPMINSTER (Pages 13 - 20)

Report attached.

#### 7 APPLICATIONS FOR DECISION (Pages 21 - 24)

Report attached.

8 P2072.22 - THE SEEDBED CENTRE AND ROM VALLEY RETAIL PARK, ROMFORD, RM7 0AZ (Pages 25 - 82)

Report attached.

9 P2071.22 - THE SEEDBED CENTRE, UNIT E5, DAVIDSON WAY, ROMFORD (Pages 83 - 108)

Report attached

#### 10 ITEMS FOR INFORMATION

#### Items for Information

#### Introduction

- 1. This part of the agenda is for the committee to receive reports and other items for information purposes only.
- 2. The items on this part of the agenda will not normally be debated and any questions of clarification need to be agreed with the chair.
- 3. The following information and advice only applies to reports in this part of the agenda.

#### **Public speaking**

4. The Council's Constitution only provides for public speaking rights for those applications being reported to Committee in the "Applications for Decision" parts of the agenda. Therefore, reports on this part of the agenda do not attract public speaking rights.

#### Late information

5. Any relevant material received since the publication of this part of the agenda, concerning items on it, will be reported to the Committee in the Update Report.

#### Recommendation

6. The Committee is not required to make any decisions with respect to the reports on this part of the agenda. The reports are presented for information only.

Zena Smith Head of Committee and Election Services

### Public Document Pack Agenda Item 4

#### MINUTES OF A MEETING OF THE STRATEGIC PLANNING COMMITTEE Council Chamber, Town Hall, Main Road, Romford RM1 3BD 28 September 2023 (7.00 - 9.00 pm)

Present:

**COUNCILLORS 8** 

John Crowder, Dilip Patel and +Christine Smith **Conservative Group** 

Havering Residents'

Laurance Garrard (Chairman), Reg Whitney (Vice-

Group

Chair) and Bryan Vincent

Labour Group Jane Keane

An apology was received for the absence of Councillor Ray Best. Councillor Christine Smith substituted for Councillor Best.

The Chairman reminded Members of the action to be taken in an emergency.

#### **DISCLOSURE OF INTERESTS** 27

There were no disclosures of interest.

#### 28 **MINUTES**

The minutes of the meeting held on 8 June 2023 were agreed as a correct record and signed by the Chairman.

#### 29 PROPOSED CENTRE CAMPUS AND ASSOCIATED DATA **DEVELOPMENT**

The Committee received an update on the proposal for a data centre campus comprising a number of buildings containing information technology infrastructure. The purpose of the report was to update the Members on the work undertaken on the project since the previous briefing. It is envisaged that the total floorspace of the data centre buildings would be in the region of 330,000 sq m, which at the time of writing would be the largest data centre in Europe.

The Committee noted that the proposal also includes the following:

- Technology-led horticulture/research facility in building(s) of circa 40,000 sq m.
- 50,000 sq m of battery storage or grid balancing infrastructure o Green open space, including visitor facilities, biodiversity,

research areas - in total covering about half of the site (105 hectares)

- A new vehicular accesses to the site would be formed.
- The level of parking is to be confirmed, but each building would have its own parking and loading areas. Details of cycle parking provision are to be confirmed.

The update re-iterated that this report does not mean that an LDO (Local Development Orders) will be made. As it was previously stated, that decision can only be reached at the end of a detailed process which fully considers all of the material planning issues. As it was set out in the report to the committee in June 2023, the decision that has been taken results in efforts now being channelled into the LDO process. The following progress was detailed:

#### Appointment of specialist advisors

The Local Development Authority (LPA) has since appointed a number of specialist advisors who will work with the LPA to progress key aspects of the project.

- <u>Ramboll</u> a global engineering, architecture and consultancy company have been appointed to undertake the Environmental Impact Assessment for the project on behalf of the LPA. Ramboll are highly experienced and qualified EIA specialists.
- Adams Hendry Consulting Ltd a chartered town planning consultancy have been appointed as planning advisors. Adams Hendry have extensive LDO experience and will support the LPA in fully considering all of the material planning issues. If an LDO is progressed, Adams Hendry will work with the LPA to prepare the LDO documentation.

Alongside the specialist advisers, programme management resource has also been made available to the Planning Team. It is the intention to appoint a dedicated planning case officer to the project.

It was stated that Officers have carefully considered the level of information that would be needed to be available to ensure that the consultation, despite its informal status, would still be meaningful for stakeholders and residents. The conclusion reached was that it is more appropriate to concentrate efforts on analysis and document production ahead of any formal consultation rather than consult prematurely, within limited information, on an informal basis. This also means that the Committee would have more detail available at the point at which the decision to begin formal consultation is sought.

The Committee also noted that consultants have been appointed, the next step is to formulate a draft Statement of Reasons, informed by all the current information about the proposal, including survey work together with a policy assessment of the scheme and identified further survey information. The draft Statement of Reasons will allow a decision to be made whether to follow the LDO route. Running parallel to that will be the preparation of the Environmental Statement described above.

The Committee noted the content of the report.

Chairman			

This page is intentionally left blank

#### **Development Presentations**

#### Introduction

- 1. This part of the agenda is for the committee to receive presentations on proposed developments, particularly when they are at the pre-application stage.
- 2. Although the reports are set out in order on the agenda, the Chair may reorder the agenda on the night. Therefore, if you wish to be present for a specific application, you need to be at the meeting from the beginning.
- 3. The following information and advice only applies to reports in this part of the agenda.

#### **Advice to Members**

- 4. These proposed developments are being reported to committee to enable Members of the committee to view them at an early stage and to comment upon them. They do not constitute applications for planning permission at this stage (unless otherwise stated in the individual report) and any comments made are provisional and subject to full consideration of any subsequent application and the comments received following consultation, publicity and notification.
- 5. Members of the committee will need to pay careful attention to the probity rules around predisposition, predetermination and bias (set out in the Council's Constitution). Failure to do so may mean that the Member will not be able to participate in the meeting when any subsequent application is considered.

#### Public speaking and running order

- 6. The Council's Constitution only provides for public speaking rights for those applications being reported to Committee in the "Applications for Decision" parts of the agenda. Therefore, reports on this part of the agenda do not attract public speaking rights, save for Ward Members.
- 7. The items on this part of the agenda will run as follows:
  - a. Officer introduction of the main issues
  - b. Developer presentation (20 minutes)
  - c. Ward Councillor speaking slot (5 minutes)
  - d. Committee questions
  - e. Officer roundup

#### Late information

8. Any relevant material received since the publication of this part of the agenda, concerning items on it, will be reported to the Committee in the Update Report.

#### Recommendation

9. The Committee is not required to make any decisions with respect to the reports on this part of the agenda. The reports are presented as background information.



# Strategic Planning Committee – Developer Presentation 7 December 2023

Pre-Application Reference: W0073.23

Location: Rainham Lodge Farm, Berwick Pond

Road.

Ward: UPMINSTER

Description: PHASED MINERAL EXTRACTION AND

INFILL THE RESULTING VOID WITH **INERT MATERIALS FROM LAND WITH** RESTORATION TO A MIXTURE OF NATURE **CONSERVATION** AND AGRICULTURE **AFTER** USES RAINHAM LODGE FARM. ALL MINERALS WILL BE TRANSPORTED TO RAINHAM QUARRY PLANT SITE **FOR AND** PROCESSING. **STOCKPILING** 

SUBSEQUENT SALE.

Case Officer: Raphael Adenegan

#### 1 BACKGROUND

- 1.1 This proposed development is being presented to enable Members of the committee to view it before a planning application is submitted and to comment upon it. The development does not constitute an application for planning permission and any comments made upon it are provisional and subject to full consideration of any subsequent application and the comments received as a result of consultation, publicity and notification.
- 1.2 The proposed planning application has been the subject of pre-application meetings with Officers. There have been up to three pre-application meetings with officers and the scheme. Additional environmental studies `and information have been provided and reviewed by specialists. Pre-application discussions with the applicants have included the principle of the development proposed including extent of development site, nature of extraction, filling and stockpiling, highways/transport matters, access, landscaping and biodiversity. The

proposals are being brought to Committee at this stage as an important part of the pre-application process.

#### 2 PROPOSAL AND LOCATION DETAILS

#### 2.1 **Proposal**

- 2.2 According the details submitted to date, the proposal is to extract mineral (sand and gravel) from the site and infill the resulting void with inert materials. All minerals extracted will be transported to Rainham Quarry Plant Site, for processing, stockpiling and subsequent sale
- 2.3 The Rainham Quarry Plant Site, is located approximately 2 kilometres to the south, adjacent to Warwick Lane and Launders Lane.
- 2.4 The proposed development will involve the extraction of approximately 2 million tonnes of high-quality aggregate, through the phased extraction of sand and gravel. The land will then be returned to near original ground levels by the importation of some 1.3 million cubic metres of inert clay and soils. The site is to be restored to a mixture of nature conservation and agricultural uses with enhanced public access. It is anticipated the whole development will take a maximum of 20 years to complete.
- 2.5 Access to the Rainham Lodge Farm site will be provided by means of a new purpose-built entrance onto Berwick Pond Road positioned to the south of the existing farm entrance. It is also proposed to re-open the northern access into Rainham Quarry Plant Site onto Warwick Lane. In addition to the formation of these access points, the applicant proposes improvements to Berwick Pond Road, Launder's Lane, and the junction at the northern end of Launder's Lane so as to accommodate the expected HGV movements.
- 2.6 In order to be able to continue to use the existing Rainham Quarry Plant Site for importation of mineral from Rainham Lodge Farm and be able to replace the existing mineral processing plant with a new plant, it will be necessary to submit a another application for consideration by the LPA. The applicant has indicated that both applications will be submitted at the same time to allow consideration to be given to the entire development proposal.

#### **Site and Surroundings**

- 2.7 Rainham Lodge Farm is some 55 hectares in size. The Site consists of agricultural land, generally sloping from the north-east to the south-west and features several small blocks of deciduous woodland in the western part of the site with existing hedgerows on specific site boundaries
- 2.8 The site is located within the Green Belt and sits within the Thames Chase Community Forest boundary, with an existing nature reserve, the Hornchurch Country Park, Ingrebourne Marshes SSSI and Ingrebourne Valley Local Nature Reserve all to the west and southwest of the site. To the east there are several Listed Buildings within 1km of the site.

- 2.9 Public footpath no.216 currently passes through the centre of the Site in a broad north-south direction.
- 2.10 The majority of the site falls within Flood Zone 1 with a small part of the western boundary falling within Flood Zone 2.
- 2.11 The application site has a PTAL rating of 0(Worst).

#### **Planning History**

2.9 There are no relevant planning decisions to the application. However, this current application is relevant:

Z0001.23 – Request for an EIA Scoping opinion regarding mineral extraction / inert filling proposal with restoration to a mixture of nature conservation and agriculture afteruses (Rainham Lodge Farm, Berwick Pond Road) with stockpiling and processing of mineral, concrete batching and aggregate bagging (Rainham Quarry, Warwick Lane) and associated Highways Improvements.

Scoping Opinion issued. Environmental Statement to be submitted with a formal application

#### 3 CONSULTATION

- 3.1 As with pre-application discussions no consultation with third parties has occurred. However, it is intended that the following will be consulted regarding any subsequent planning application:
  - Natural England
  - Havering Friends of the Earth
  - Environmental Health
  - RSPB
  - Lead Local Flood Authority
  - Highways
  - Landscape Place Services
  - Ecology Place Services
  - The Environment Agency
  - DEFRA
  - Historic England (Archaeology)
  - The Mayor of London (referable application)

#### 4 COMMUNITY ENGAGEMENT

4.1 In accordance with planning policy and guidance, the developer should consult the local community on these proposals as part of the pre-application process. Consultation has already taken place with the applicant hosting a website, holding a public event and inviting comments. The website can be viewed at https://www.rainhamquarry.co.uk/

#### 5 MATERIAL PLANNING CONSIDERATIONS

- 5.1 The main planning issues raised by the application that the Committee must consider are:
  - Principle of development
  - Green Belt
  - Landscape and Visual Impact
  - · Geology, Hydrology and Flood Risk
  - · Access, the impact on the highway network and Lorry Routeing
  - Air Quality and Dust

#### 5.2 Principle of Development

- The London Borough of Havering, as per Policy SI 10 of the London Plan is required to maintain a sand and gravel landbank of at least 1.75 million tonnes throughout the plan period (until to 2041) this equates to a seven year landbank. The Council last formally produced a Local Aggregate Assessment (LAA) in October 2014. The conclusion of this was that the Council's landbank was approximately 2.5 years on the basis of a permitted reserve of 700,000 tonnes. Since October 2014, planning permission has however been granted for mineral extraction at East Hall Farm, Wennington Hall Farm and Madina Farm.
- The London Borough of Havering, even with the operations at East Hall Farm, Wennington Hall Farm and Madina Farm, does not have a sufficient landbank to comply with the apportionment figure detailed in the London Plan. Whilst the landbank position has improved with the granting of planning permission for East Hall Farm, Wennington Hall Farm and Madina Farm, these have a finite life. It is considered that planning policy dictates that the Council (as the mineral planning authority), in the circumstances, should generally supports proposals for mineral bearing development subject to no significant adverse environmental impacts.
- When preferred sites for mineral extraction to achieve a seven year sand and gravel landbank during the plan period are identified, applications for mineral development have to be assessed on their individual merits, as per Policy 38 of the Local Plan. In terms of the principle of development, it is therefore considered that in providing additional mineral reserve broad policy support exists for the development coming forward as the sand and gravel landbank in Havering is currently below seven years.

#### 5.3 **Green Belt**

- The Government attaches great importance to Green Belts. The fundamental aim of Green Belt policy is to prevent urban sprawl by keeping land permanently open; the essential characteristic of Green Belts are their openness and their permanence. .
- Paragraph 150 of the NPPF identifies certain forms of development which are not inappropriate in Green Belt provided they preserve the openness of

the Green Belt and do no conflict with the purposes of including land in Green Belt. These include mineral extraction.

 In context of the above, it is considered that mineral extraction is capable of being judged to be appropriate development in the Green Belt, subject to an assessment in regard to preserving openness. Accordingly, it is considered that the landscape impacts of the proposal be assessed, recognising that the presence of buildings, plant, and bunds will be temporary albeit for up to a 20 year period. Members may wish to comment on this part of the proposal particularly with regards to impact on openness and impact on Green Belt.

#### 5.4 Landscape and Visual Impact

- Mineral extraction by its very nature can be visually intrusive. As existing this is an agricultural field, and largely blends into the adjacent landscape setting.
- Of note in respect of this development, the proposals should harness the topographical and ecological character of the site and complement or improve the amenity and character of the area through its appearance, materials used, layout and integration with surrounding land and buildings.
- The proposal will introduce soil bunds of few metres high, which would be visible from nearby areas and accordingly appear as an incongruous landform in the landscape. Given the proposed timeframe for the development it is also considered that it is likely that the bunds would be able to be grassed.
- Mindful of the site topography, it is considered that machinery would be visible from nearby areas, above the screening bunds, and in the case of vehicles when these are travelling down the access road.
- The applicant has been working with the Council Landscaping Consultant in developing a Landscape Strategy including a management and maintenance plan for the landscape elements, which would include mitigation measures on:
  - Long term design objectives
  - Management responsibilities
  - Details of operations and procedures
  - Task table/ annual matrix
  - Plans indicating any rotational cutting or management e.g. hedgerows and meadows
  - Decommissioning of the site structures and restoration of the land back to agricultural use.
  - Potential impact on views from the nearby Hornchurch Country Park
- Members may want to know how the visual impact of the proposals on the landscape will be minimised and the restoration plan proposed.

#### 5.5 Geology, Hydrology and Flood Risk

 Given the site locality and that much of the surrounding area has previously been worked and infilled, the impact upon groundwater flow would need to be fully considered. The applicants have outlined that surface water run-off, post restoration would be controlled by a perimeter drain which would collect surface run-off from the field and route it to a soakaway (pond).

 Turning to flood risk and drainage, the majority of the site is located within Flood Zone 1 at low probability to flooding. The site is proposed to be worked wet and accordingly there would be no excess discharge from dewatering during the course of operations. The site is proposed to be restored to existing levels and agricultural use. A Flood Risk Assessment should include measure to mitigate flooding or improve discharged water quality to be taken into account as part of the landscape strategy.

#### 5.6 Access, the impact on the highway network and parking provision

- It is proposed to reinstate an historic site access to the Rainham Quarry (RQ) site from Warwick Lane. The proposed operational route for extraction activity is identified as being between the Rainham Lodge Farm (RLF) site and the RQ site along Berwick Pond Road in both directions, consideration has been given to the predicted journey time along this route.
- As detailed the application principally involves two stages the extraction and the restoration (infilling). The estimated vehicle movements associated with the extraction would be approximately 114 two-way HGV movements per day (57 in each direction), which equates to a total of approximately 11 two-way HGV movements per hour (assume 6 in each direction) over an 11- hour operational day.
  - Hours of operation (all activities) will be:
     Mondays to Fridays 07:00 to 18:00
     Saturdays 07:00 to 13:00
     No operations will take place on Sundays or Public Holidays.
- The submitted Technical Note raises the following issues which require a detailed response from the Highways Authority. The techical note sets out the following:
  - The note suggests that HGV's travelling to/from the minerals site will not meet on Berwick Pond Road. However, there is no detail on how that will be ensured and whilst it may be possible to control vehicles "shuttling" between the site and the processing site, control of vehicles carrying restoration material will be difficult.
  - The note proposes widening works to various points along Berwick Pond Road to allow two HGV's to pass, but there would remain a section of Berwick Pond Road where widening is not possible and HGV's passing may result in cutting up of the verge/mud on road.
  - The left-turn out of the access from Rainham Quarry is tracked to show the HGV would cross the central white line onto the opposite side of the road. There is a similar issue with the left turn into of the mineral site crossing onto the other side of the road. Changes to the design of these junctions and/or restrictions on turning directions may be necessary
  - The note proposes a priority arrangement on Launders Lane where it narrows over the watercourse.

- The note mentions the lack of visibility on the Launders Lane/Upminster Road North/Berwick Pond Road/Warwick Road junction and suggests that this is due to a fence on highway land. This would need to be addressed.
- There is no mention in the note about the strength/condition of the roads to cope with additional heavy vehicles, including whether any of the current structures over water courses are strong enough and such studies may be required as part of any application submission..
- It is expected that the issues listed above would have been satisfactorily addressed prior to submission of the formal planning application.

#### 5.7 **Amenity Impacts**

• The nearest residential properties to the site are those to the north on Hacton Lane and to the northeast on Park Farm Road at the junction with Berwick Pond Road, circa 100m and 180m respectively from the area of extraction as the crow flies. The access point to the site from Berwick Pond Road is only 73m from entrance to Rainham Lodge Farm. Given the distance from nearby residential properties to the actual extraction area it is considered that the development could have the potential to give rise to noise impacts but it is considered that the phasing of the works would help mitigate the impact..

#### 5.8 Air Quality and Dust

- Policies 33 and 34 of the Local Plan detail that planning permission will only be granted where new development, both singularly and cumulatively, does not cause significant harm to air quality and does not cause a breach of the targets set in Havering's Air Quality Management Area Action Plan.
- The applicant is expected to carry out an air quality and a noise impact assessments as part of this application process.

#### 5.9 Restoration & Public Rights of Way

- Site restoration would be back to existing levels, achieved through the importation of inert materials. No processing of material is proposed as part of the restoration, with the applicant suggesting all material to be imported would be strictly inert, sourced from the excavation sector of the construction market. With regard to this, once the imported material has brought the surface up to the base of the soil, the indigenous soils stored in the screening bunds would be re-spread. Following this, it is proposed that the site would be returned to an agricultural use.
- The Technical Guidance to the NPPF details that applicant's as part of reclamation schemes should demonstrate that the site can be reclaimed to an acceptable standard and after use. It is suggested that appropriate conditions should be imposed by the local planning authority to ensure that the restoration and after use is achieved.
- The proposal would involve the diversion of the existing footpath during the works from the south to the north of the site and to be restored after the restoration works have been completed.

#### **Financial and Other Mitigation**

5.10 Any subsequent planning application will be supported by a package of measures secured under s106 of the Town and Country Planning Act 1990 or the Community Infrastructure Levy (as appropriate), to mitigate impacts of the proposed development.

#### 5.11 Other Planning Issues:

- Heritage and Archaeology
- Ecology
- Open Space and Recreation provision post-restoration
- Noise
- Vibration

#### Conclusion

- 5.12 The proposed development has been considered at pre-application meetings with officers, and the scheme is being developed as a result. There are some aspects that require further work as identified in this report and Members' guidance will be most helpful to incorporate as the various elements are brought together.
- 5.13 Further, it is possible that this scheme could come back to this Committee for final review as part of the continuing Pre-Application engagement but only if members seek further clarification.

## Agenda Item 5

#### **Applications for Decision**

#### Introduction

- 1. In this part of the agenda are reports on Strategic Planning applications for determination by the committee.
- 2. Although the reports are set out in order on the agenda, the Chair may reorder the agenda on the night. Therefore, if you wish to be present for a specific application, you need to be at the meeting from the beginning.
- 3. The following information and advice only applies to reports in this part of the agenda.

#### **Advice to Members**

#### Material planning considerations

- 4. The Committee is required to consider planning applications against the development plan and other material planning considerations.
- 5. The development plan for Havering comprises the following documents:
  - London Plan Adopted March 2021
  - Havering Local Plan 2016 2031(2021)
  - Site Specific Allocations (2008)
  - Site Specific Allocations in the Romford Area Action Plan (2008)
  - Joint Waste Development Plan (2012)
- 6. Decisions must be taken in accordance with section 70(2) of the Town and Country Planning Act 1990 and section 38(6) of the Planning and Compulsory Purchase Act 2004. Section 70(2) of the Town and Country Planning Act 1990 requires the Committee to have regard to the provisions of the Development Plan, so far as material to the application; any local finance considerations, so far as material to the application; and any other material considerations. Section 38(6) of the Planning and Compulsory Purchase Act 2004 requires the Committee to make its determination in accordance with the Development Plan unless material planning considerations support a different decision being taken.
- 7. Under Section 66 of the Planning (Listed Buildings and Conservation Areas) Act 1990, in considering whether to grant planning permission for development which affects listed buildings or their settings, the local planning authority must have special regard to the desirability of preserving the building or its setting or any features of architectural or historic interest it possesses.
- 8. Under Section 72 of the Planning (Listed Buildings and Conservation Areas) Act 1990, in considering whether to grant planning permission for development which affects a conservation area, the local planning authority must pay special

- attention to the desirability of preserving or enhancing the character or appearance of the conservation area.
- 9. Under Section 197 of the Town and Country Planning Act 1990, in considering whether to grant planning permission for any development, the local planning authority must ensure, whenever it is appropriate, that adequate provision is made, by the imposition of conditions, for the preservation or planting of trees.
- 10. In accordance with Article 35 of the Development Management Procedure Order 2015, Members are invited to agree the recommendations set out in the reports, which have been made based on the analysis of the scheme set out in each report. This analysis has been undertaken on the balance of the policies and any other material considerations set out in the individual reports.

#### Non-material considerations

- 11. Members are reminded that other areas of legislation cover many aspects of the development process and therefore do not need to be considered as part of determining a planning application. The most common examples are:
  - Building Regulations deal with structural integrity of buildings, the physical performance of buildings in terms of their consumption of energy, means of escape in case of fire, access to buildings by the Fire Brigade to fight fires etc.
  - Works within the highway are controlled by Highways Legislation.
  - Environmental Health covers a range of issues including public nuisance, food safety, licensing, pollution control etc.
  - Works on or close to the boundary are covered by the Party Wall Act.
  - Covenants and private rights over land are enforced separately from planning and should not be considered.

#### Local financial considerations

- In accordance with Policy 6.5 of the London Plan (2015) the Mayor of London has introduced a London wide Community Infrastructure Levy (CIL) to fund CrossRail.
- 13. Other forms of necessary infrastructure (as defined in the CIL Regulations) and any mitigation of the development that is necessary will be secured through a section 106 agreement. Where these are necessary, it will be explained and specified in the agenda reports.

#### Public speaking and running order

- 14. The Council's Constitution allows for public speaking on these items in accordance with the Constitution and the Chair's discretion.
- 15. The items on this part of the agenda will run as follows where there are registered public speakers:

- a. Officer introduction of the development
- b. Registered Objector(s) speaking slot (5 minutes)
- c. Responding Applicant speaking slot (5 minutes)
- d. Ward Councillor(s) speaking slots (5 minutes)
- e. Officer presentation of the material planning considerations
- f. Committee questions and debate
- g. Committee decision
- 16. The items on this part of the agenda will run as follows where there are no public speakers:
  - a. Where requested by the Chairman, officer presentation of the main issues
  - b. Committee questions and debate
  - c. Committee decision

#### Late information

17. Any relevant material received since the publication of this part of the agenda, concerning items on it, will be reported to the Committee in the Update Report.

#### Recommendation

18. The Committee to take any decisions recommended in the attached report(s).





## Strategic Planning Committee 7 December 2023

Application Reference:	P2072.22
------------------------	----------

Location: The Seedbed Centre and Rom Valley Retail Park, Rom Valley Way, Romford, RM7 0AZ.

Ward St Albans

Description: Outline phased development

incorporating details of access to the site with all other matters reserved for a comprehensive redevelopment comprising demolition of existing buildings and redevelopment of the site for a mix of uses built over 3-12 storeys to include up to 840 residential units (Class C3), at least 3,000sqm light industrial (Class E) and general industrial (Class B2) uses, retail / restaurant / café up to 200sqm, associated landscaping, public realm, parking, refuse storage and other

associated works.

Case Officer: Richard Byrne

Reason for Report to Committee: The application is referable to the Mayor of

London under the Town and Country Planning (Mayor of London) Order 2008.

#### 1.0 SUMMARY OF KEY REASONS FOR RECOMMENDATION

- 1.1 This report sets out the detailed considerations for the outline planning application on land at Rom Valley Way in Romford, a site known as Seedbed Centre and Rom Valley Way Retail Park. The application is for the comprehensive redevelopment of the site for a mixed use development which is residential led and would deliver up to 840 new homes as well as a minimum of 3,000sqm of industrial floorspace, plus retail and leisure floorspace, public and private open space, highways improvements, landscaping and other benefits such as the naturalisation of the River Rom. The following report will set out the material planning considerations as they relate to each main issue. The report will also give a detailed review of the proposed development as well as considering the potential environmental impacts, which can be positive or negative, as addressed by the submitted Environmental Impact Assessment and the accompanied Environmental Statement.
- 1.2 The approach to site layout, height and massing has been given carefully consideration with regard to the location of the site. Where the proposal exceeds the council's expectations the

harm is appropriately mitigated/balanced out overall. This initial scale and design was also reviewed by Members of the Strategic Planning Committee and the Council's Quality Review Panel.

- 1.3 The proposed development would secure the provision of onsite affordable housing. Overall, the number of units proposed would positively add to the Council's housing delivery targets. The scheme has appropriately retain a significant level of industrial floorspace given the policy designation of part of the site.
- 1.4 Officers consider that the proposal would protect the natural and built environment in accordance with the principles of sustainable development and meet an identified housing need. The proposal is sustainable in terms of transportation and would not have undue impact on the visual character of the area.
- 1.5 The proposed development of the site would result in a modern, contemporary design that responds positively to the local context, and would provide appropriate living conditions which would be accessible for all future occupiers of the development.
- 1.6 The recommended conditions and Heads of Terms would secure future policy compliance by the applicant on the site and ensure any unacceptable development impacts are mitigated.
- 1.7 Officers consider the proposal to be acceptable, subject to direction from the Mayor for London, the completion of a Section 106 legal agreement and conditions.

#### 2.0 RECOMMENDATION

- 2.1 That the Committee resolve to GRANT planning permission subject to:
  - Any direction by the London Mayor pursuant to the Mayor of London Order
  - Prior to completion of a legal agreement to secure the following planning obligations:

#### **Affordable Housing**

- 11% (by habitable rooms) of units (85 units) of which, the tenure split is 30% intermediate (25 units) and 70% Social Rent (60 units).
- Of the total amount of affordable housing the Social Rent would comprise 10% for 1 Bed 2P, 40% for 2 Bed4P, 40% for 3 Bed 6P and 10% for 4 Bed 6P
- Early, mid and Late Stage Viability Review mechanisms to enable up to 35% affordable housing.

In terms of grant funding, the applicant has detailed that the provision of 10% Affordable Housing is not contingent on the receipt of grant subsidy (i.e. the S106 will not seek to secure a lower quantum where grant is not available). A grant mechanism can be included in the S106 which requires the developer to apply for grant ahead of each RMA and to increase the affordable housing where grant is provided.

#### **Highways**

- For the improvement of Rom Valley Way between the roundabout and edge of the site for cycle way, footway and highway improvements £1.4milion;
- The provision of 1 car club space on the site and 2 years free membership for future residents to the Car Club;
- Submission of Travel Plans covering the residential and commercial elements of the scheme. The full travel plan should include car and cycle parking monitoring;

- The developer to ensure the effective implementation, monitoring and management of the travel plan for the site.
- Car free restriction on obtaining parking permits to be secured by agreement pursuant to Section 16 of the Greater London Council (General Powers) Act 1974.
- Towards further consultation/assessment/implementation of a local Controlled Parking Zone

#### **Education provision**

- The land pursuant to P2071.22 shall be safeguarded for the purposes of a new school for a defined period
- The applicant shall grant LBH an option to require the transfer of the applicant's interest in the school site (including all necessary rights of access over the applicant's retained land
- The transfer of the school site to LBH for a nominal consideration (or its nominated school provider) is on the basis that is shall only be used as a school
- If LBH elects not to exercise the option of delivering the school, then the applicant will pay a section 106 financial contribution towards education provision in the borough.

#### **NHS** Healthcare contribution

• Total contribution - £2,913,731

#### **Carbon offset**

- To prepare and submit an updated energy statement;
- To pay the relevant carbon offset contribution to the local authority carbon offset fund pursuant to the approved updated Energy Assessment. (On the basis of the indicative scheme the financial contribution of £1,388,011).

#### **Public Open Space Enhancements and Play Space**

- A detailed scheme to show how public open space and play spaces are set out and enhanced to achieve policy compliance within each phase;
- Demonstration that sufficient enhancements, the public open spaces and play spaces can be provided cumulatively across the site to achieve policy compliance if provision falls short proportionally to the occupiers within a phase;
- Demonstration how the public open spaces and play spaces are brought into use and made available for future occupiers and members of the public during and post completion of 1) the relevant phase and 2) any adjacent phases which may have an impact in respect of public safety;
- A contribution for offsite public open space should on site provision fall short of policy compliance – level to be determined.

#### **Employment**

- A scheme to identify where a minimum of 10% total gross commercial floorspace as affordable workspace for a minimum of 5 years is within the development and a timetable of how it will be provided and its provision.
- Submission and approval by the council of a training and recruitment plan
- Submission and approval by the council of an education commitments Plan
- Provide Skills Training Roles for construction apprenticeships
- Secure that at least 20% for local suppliers during the construction.
- In the event that the skills training roles have not been achieved in relation to a phase and/or the target for employment to local residents are not achieved and/or 20% of local are not used to pay a Skills Training Shortfall Contribution and/or a local employment shortfall contribution and / or a Local supplier shortfall contribution prior to occupation of that phase using a formula

#### **Legal Costs, Administration and Monitoring**

- A financial contribution (to be agreed) to be paid by the developer to the Council to reimburse the Council's legal costs associated with the preparation of the planning obligation (irrespective of whether the agreement is completed) and a further financial obligation (to be agreed) to be paid to reimburse the Council's administrative costs associated with monitoring compliance with the obligations.
- 2.3 That the Director of Planning is delegated authority to negotiate the legal agreement indicated above and that if not completed by the 31<sup>st</sup> August 2024 the Director of Planning is delegated authority to refuse planning permission or extend the timeframe to grant approval.
- 2.4 That the Director Planning is delegated authority to issue the planning permission and impose conditions [and informatives] to secure the following matters:

#### **Proposed Conditions:**

- 1. Time Limit
- Reserved Matters to be Submitted
- 3. Timing of Reserved Matters Submission
- 4. Timing of Reserved Matters Commencement
- 5. Parameter Plans
- 6. Approval of Reserved Matters
- 7. Phasing Plan
- 8. Design Code
- 9. Existing and Proposed Site levels
- 10. Maximum number of residential units (840)
- 11. Minimum amount of industrial space to be provided (3,000sqm)
- 12. Partial Discharge Allows for Phasing of development
- 13. Approval of Materials
- 14. Access to Phases
- 15. Accessibility and Management Plan Residential
- 16. Accessibility and Management Plan- Non-Residential
- 17. Accessibility of Public Realm
- 18. Car parking design and management plan
- 19. Occupier and Visitor Cycle Parking
- 20. Boundary treatments
- 21. Secure by Design
- 22. Accessibility and Adaptability M4(2) and M4(3) housing
- 23. Refuse Storage and Segregation for Recycling/Refuse Collection Strategy
- 24. Energy strategy
- 25. Energy compliance
- 26. Overheating modelling
- 27. Urban Greening Factor
- 28. Biodiversity Enhancement Strategy
- 29. Accordance With Ecological Appraisal Recommendations
- 30. Construction Environmental Management Plan for biodiversity
- 31. Concurrent With Reserved Matters: Biodiversity Net Gain Plan
- 32. Concurrent With Reserved Matters: Landscape And Ecological Management Plan
- 33. Wildlife Sensitive Lighting Design Operational Scheme
- 34. Further Surveys for Developments Phased over a Long Period
- 35. Living Roofs
- 36. Nesting Birds and Bat Roosts
- 37. Bird Hazard Management Plan

- 38. Protection of Trees
- 39. Vegetation Clearance
- 40. Examination of Trees for Bats
- 41. Air Quality Assessment
- 42. Kitchen Ventilation Equipment
- 43. Airborne Noise Purpose built houses
- 44. Airborne Noise Flats
- 45. Noise levels from plant and machinery
- 46. Noise from site
- 47. Noise from mechanical ventilation
- 48. Road Noise
- 49. Hours of Operation- Non-Residential 0700 to 2300 (Deliveries 0700 to 2100)
- 50. Lighting Strategy including safety lighting for tall buildings
- 51. Flood Risk
- 52. Drainage Strategy based on SuDs Principles
- 53. Drainage Maintenance
- 54. Piling (including vibration) Method Statement
- 55. Non-Road Mobile Plant and Machinery ("NRMM")
- 56. Oil Interceptors
- 57. Contamination Remediation Scheme
- 58. Unexpected Contamination
- 59. Construction Environmental and Site Waste Management Plan
- 60. Recycling and Waste Reporting
- 61. Whole Life Cycle Carbon assessment
- 62. GLA 'Be Seen' energy monitoring requirements
- 63. Demolition and Construction Hours(8am to 6pm Mon-Fri, 8am to 1pm Sat, none Sunday and Bank Holidays)
- 64. Foundation Design
- 65. Circular Economy Statement, monitoring report and completion report
- 66. Permitted Development Withdrawal, including use classes restriction and fencing
- 67. Satellite Dishes
- 68. Fire Safety
- 69. Daylight\sunlight
- 70. Cranes
- 71. Delivery and servicing plan for residential uses
- 72. Delivery and servicing plan for non-residential uses
- 73. Archaeology (Written Scheme of Investigation)
- 74. Archaeology (Display and Interpretation)
- 75. Water efficiency

#### **Informatives**

- 1. Planning obligations
- 2. Phases planning permission
- 3. Street naming and numbering
- 4. Thames Water
- 5. Lighting
- 6. Environmental Health Gas
- 7. Written scheme of investigation
- 8. London Fire
- 9. Contaminated land
- 10. Refuse
- 11. Deemed discharge
- 12. Pre-commencement conditions
- 13. Highway legislation

- 14. Temporary use of the public highway
- 15. Adoption of roads
- 16. Surface water management
- 17. Highway approval required
- 18. Secure by design
- 19. Community Infrastructure Levy (CIL)
- 20. NPPF positive and proactive

#### 3.0 SITE AND SURROUNDINGS

- 3.1 The application site is located on the eastern side of Rom Valley Way and comprises two separate elements: The Seedbed Centre, Davidson Way and the Rom Valley Retail Park, Rom Valley Way. The Seedbed Centre element is located to the north-east of the wider site with access from Davidson Way. The Rom Valley Retail Park element of the site fronts Rom Valley Way, the A125. The application site consists of circa 40 small industrial / commercial units, with an associated café and car parking. There are also five two-storey retail warehouse units and a single-storey restaurant.
- 3.2 To the north of the site is a Homebase retail warehouse with ancillary parking. To the north of the Homebase site is Oldchurch Road (the Ring Road) with the Bridge Close site with proposed development currently at pre-application stage. (PE/00213/2017 a mixed use development including up to 1,070 homes, a school and commercial units) .To the north-east, east and south of the site beyond the River Rom which forms the eastern boundary to the site, residential properties such as Victorian Villas on South Street and also the apartment block The Maltings. This area is predominantly suburban 2 to 3-storey residential dwellings and 4-storey apartments fronting South Street, with car parking and back gardens on the eastern bank of the river.
- 3.3 To the west, this is defined by the Rom Valley Way, a busy four lane highway. Opposite this, there is the former Ice Rink Site (P0615.21) which has an extant Hybrid permission for phased mixed-use development for the provision of seven blocks (Block A to G) of 2 to 12 storeys to include up to 972 residential units.
- 3.4 The Seedbed Centre is identified as a Locally Significant Industrial Site (LSIS) and falls within the Romford Strategic Development Area and London Plan Opportunity Area. The site is irregularly shaped 2.75ha, measuring approximately 270m north to south and 130m from west to east. The site is located to the south of Romford Town centre and some 500m from Romford Railway Station. There is a PTAL rating for the site of between 6a (Excellent) 4 (Good), where 0 indicates extremely poor access to public transport and 6b indicates excellent access to public transport.
- 3.5 The River Rom corridor to the east of the site is located within Flood Zone 2/3a. There are no listed building at or near the site and it does not fall within a Conservation Area; however, the site does fall within Havering Archaeological Priority Areas (1).
- 3.6 The site slopes down from the east to the west and north to the south, with maximum levels of difference of approximately 1.5m. There is a drop in levels from the site down to the River Rom of between 1 and 1.5m.
- 3.7 The Seedbed Centre currently has a total of 2,987sqm; comprising 1,788sqm (B1C/B2/B8, now Class E/B2/B8), 724sqm (B1a, now class E), 253sqm (A1, now class F2), 223sqm (Sui Generis) of floorspace whilst the Rom valley Retail Park has 7,097sqm (6,787sqm A1 (now class E(a)) and 310sqm A3 (now class E(b)) of floorspace.

#### 4.0 DESCRIPTION OF PROPOSAL

4.1 The application has been submitted in outline with details of 'means of access' to the site being provided with all other matters reserved. The scheme proposes a comprehensive, phased, mixed use development of the site. The outline planning application (OPA) seeks approval for:

**Access -** 'means of access' forms part of the outline submissions and is defined as, 'accessibility to and within the site for vehicles, cycles and pedestrians in terms of the positioning and treatment of access and circulation routes and how they fit into the surrounding network'.

**Use** – the types of use or uses proposed for the development and any distinct development zones within the site:

**Amount** – the amount of development proposed for each use, in the form of floorspace or number of residential units;

**Layout** – an indicative layout showing the approximate location of buildings, routes and open spaces in the proposed development. The planning application seeks approval of parameters associated with the location of built development and associated key open spaces and routes as set out in the Parameter Plans;

**Scale** – the upper and lower limit for the heights of buildings, building setbacks and number of storeys. The parameters for the maximum height of buildings are set out in the Parameter Plans:

**Appearance -** The planning application seeks approval of a Design Code to establish a set of Design Guidelines; and

**Landscaping** – an indicative layout and potential species to be planted. The planning application seeks approval of landscaping guidelines via the Design Code.

- 4.2 As such, details of the layout, scale, appearance and landscaping of the development (other than those outlined above and set by the Parameter Plans, Development Specification and Design Code) are not under consideration at this stage and are to be considered under future reserved matters applications. Subject to the acceptability of the proposal as currently proposed, the above documents would provide a framework for these subsequent details to be prepared.
- 4.3 Although all matters are reserved excluding means of access, the outline planning application (OPA) sets out the following principles for the outline part of the site:

#### Buildings to be demolished

- 4.4 The proposed development would entail the demolition of all the buildings and structures at the Seedbed Business and Rom Valley Retail Park.
- 4.5 The demolition will however be phased to allow the re-housing some of the existing light industrial space in the Seedbed Centre to ensure that no less than 3000 square metres of employment floorspace is maintained within the site. Block E within the existing Seedbed Centre, which equates to 1,000sqm, will not be demolished until the final phase (No. 5). Access to block E will be maintained from the existing northern entrance until phases 1, 2 and P3a & b are implemented. Once implemented access will be provided to block E from the southern access. Once all the new replacement employment space is provided in phases P1 to P4 then demolition of block E can take place as part of the delivery of the final phase (P5).

#### Description of the Development

- 4.6 The applicant has detailed that works would be undertaken over five phases and that further supporting documents in relation to phasing will be provided at reserved matters stage in order to allow flexibility. It is however detailed that the majority of the delivery of employment floorspace will be included in Phase 1 in order for the proposals to be Planning Policy Compliant and maintain the protection of the employment floorspace currently at the Seedbed site (LSIS designation).
- 4.7 The submitted Parameter Plans set out the development zones that comprise the masterplan for the site. These are also further detailed within the Development Specification Document, DAS and Design Code. It is intended that reserved matters applications would be submitted in accordance with the phasing of the development.
- 4.8 There are six Plots; Plots A1, A2, B, C, D1 and D2:

#### **Description of each phase**

Development Plot is shown in fig 1
Phasing is indicative and is shown in fig 2

#### Phase 1 - Plot A1

- 186 Residential dwellings
- Light industrial provision 1,531sqm
- General industrial provision 47sqm)

This phase will deliver new homes and a large proportion of the light industrial workspace, re-housing 85% of the existing light industrial space in the Seedbed Centre with adjoining streets and public realm.

#### Phase 2 - Plot A2

- 152 Residential dwellings,
- light industrial provision 987sqm
- General industrial provision 47sqm

This Phase will continue the delivery and re-provision of the Seedbed Centre. Moving most of the remaining tenants from the Seedbed Centre.

#### Phase 3a – Considered under separate application P2071.22

- Two Form Entry School
- Soft landscape area on the north side of building
- Enclosed hard landscaping on the south side of the building

#### Phase 3b - Plot B

- 66 Residential dwellings
- 54 sqm flexible retail, restaurant and café uses (Class E)

#### Phase 3c

• Works along the River Rom improvement will also commence in this phase.

#### Phase 4 - Plot D2

- 169 Residential Dwellings
- Light industrial provision 435sgm
- 105 sqm flexible retail, restaurant and café uses (Class E)

#### Phase 5 - Plot D1

- 127 Residential dwellings
- 41 sqm flexible retail, restaurant and café uses (Class E)

- 4.9 The proposal varies in height and a range of maximum and minimum heights are outlined on the submitted parameters plans. It is intended that the blocks will vary between 3 and 12 storeys:
  - Plot A1 3-12 storeys
  - Plot A2 3-12 storeys
  - Plot B 6-8 Storeys
  - Plot C 3-8 storeys
  - Plot D1 3-9 storeys
  - Plot D2 3-12 storeys
- 4.10 In addition, there will be extensive landscaping and public realm across the site. Local connectivity and permeability will be enhanced with new routes across the site with the inclusion of various parks sheltered from the activity along Rom Valley Way.

#### Access and Routes

4.11 The accompanying Design & Access Statement and Design Code outline the development layout. The Development is anticipated to be primarily car free, however, 26 residential accessible Blue Badge spaces, one car club space, 16 work spaces users parking areas and 1 blue badge space for workplace users. There are also 1,550 cycle spaces (22 for visitors).

#### Overall Amount of Development Proposed

4.12 The table below sets out the development floorspace applied for under each use class, which would be the maximum amount that could be provided across the development under the full and OPA:

Use Class	Proposed maximum units / floorspace (sqm GEA)
Residential (Class C3)	Up to 840 units or 83,365sqm
Light Industrial (Class E)	2,953sqm (+1,989sqm associated back of house area)
General Industrial (Class B2)	47sqm
Retail / Food & Drink (Class E)	200sqm

#### Phasing

4.13 The development would come forward on a phased basis and anticipated there would be five phases of development (set out on the plan below):

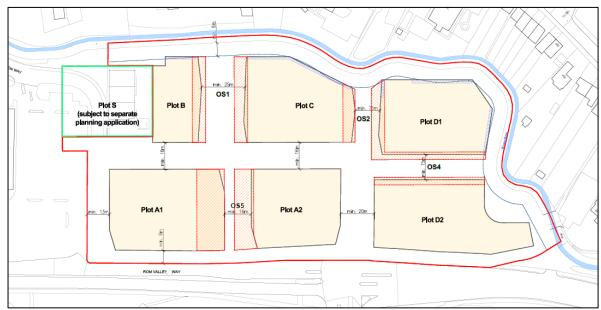


Fig 1: Development Plot Plan

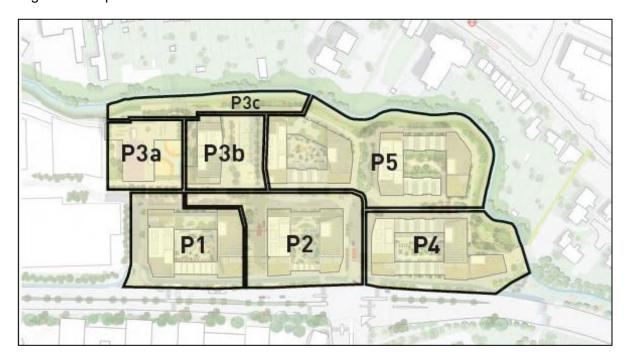


Fig 2: Indicative phasing plan

#### 5.0 PLANNING HISTORY

- 5.1 A planning history search revealed an extensive planning background, as this application seeks the complete re-development of a particular site, the specific historical permissions issued to the land in question are not considered overly relevant in this instance, except for:
- P0891.87 Outline application for the development of part for residential purposes and the remainder for non-food retail warehousing together with ancillary car parking and servicing. Approved 23<sup>rd</sup> September 1987.

- E0031.18 Certificate of Lawfulness for the existing use of eight units as light industrial (Class B1c). Approved 12<sup>th</sup> December 2018.
- E0030.18 Certificate of Lawfulness for the existing use of eight units as Office (Class B1a). Approved 12<sup>th</sup> December 2018.
- P1226.20 Outline planning application incorporating details of access to the site and with all other matters reserved for a comprehensive phased mixed-use development as set out in the Development Specification (August 2020) comprising demolition of existing buildings and structures and redevelopment of the site for a mix of uses comprising business and employment uses, (within Use Classes B1(a), B1(b), B1(c) up to 7,804sqm); residential dwellings (within Use Class C3 up to 1,072 units); energy centre (Sui Generis use up to 801sqm); retail and restaurant uses (within Use Classes A1, A2 and A3 up to 339sqm); community uses (Use Class D1); health centre (Use Class D1 up to 1,761sqm); together with public open space including the provision of a riverside walkway; inclusion of basement space, storage; associated car and cycle parking; alteration of existing pedestrian and vehicular access and means of access and circulation within the site; together with new private and public open space and site preparation works. Application withdrawn May 2021.
- P1882.21 Temporary Change of Use from Use Class E (Retail) to Use Class E (Food Shop) for a period of 7 years (Revised Description). Approved 15 December 2021.

#### **Pre-Application Discussion**

- Prior to the submission of this planning application, the applicant has engaged with LBH planning and design officers over 2 years. The applicant has entered into a Planning Performance Agreement (PPA) with the Council to formalise the pre-application stage of engagement in respect of the proposals. Pre-application discussions have taken place with Council officers, TfL, the Greater London Authority (GLA) and other statutory consultees under the terms of the PPA.
- 5.3 The development falls within the thresholds as set out in Schedule 2 of the Town and Country Planning (Environmental Impact Assessment) Regulations 2017, whereby an EIA is required for the purposes of assessing the likely significant environmental effects of the development. A Scoping Opinion was previously issued on the 24<sup>th</sup> January 2022 which commented on the approach and methodology for assessing the impact of the following environmental topics:
  - Transport
  - Air Quality
  - Noise and Vibration
  - Ground Conditions
  - Water
  - Ecology
  - Landscape, Townscape and Visual Amenity
  - Socio-economic
  - Archaeology
  - Waste Management; and
  - Climate Change and renewable Energy
- 5.4 Officers agree that the site comprises previously developed land and the principle of a mixeduse residential led development is acceptable subject to the application submission demonstrating that density, massing, height layout, access and landscaping are acceptable. In respect of the design of the proposals, the scheme has also been subject to post

submission discussions with Officers as well as reviews by the Quality Review Panel. Officers expressed throughout the pre-application process that the layout arrangement, quantum and quality of the development, detail of the improvement / naturalisation of the River Rom, improvement, creation and integration of access routes will carry significant weight in the determination of an acceptable proposal.

5.5 The proposals have evolved considerably since first being presented to the QRP. A number of positive changes to the overall masterplan concept have been incorporated into the final scheme - a number of elements relating to the proposal were made to the scheme prior to submission, as well as further amendments post submission with the council's design officers. As such the scheme has evolved with positive changes following the Quality Review Panel in order to address comments that have been made.

Summary of QRP Comments and Officer Comments – 15 February 2022		
QRP Comment	Officer Comments	
The panel would like to understand the fundamental design moves that will inform the design code and parameter plans, to ensure that this becomes a good place to	The applicant has detailed that multiple option studies were presented in the first two pre-app meetings, leading to a preferred option. Overall quantum has also been revised down as design solutions interrogated further. Distribution of ground floor uses was reviewed to cluster uses and provide stronger local character.	
The panel has some concerns about the proposed massing, and feels that tall buildings here would require further justification. As a peri-urban site, the scheme has an important role to play in managing the transition from the town centre into the suburban hinterland. The massing could also benefit from being redistributed, with height focused on Rom Valley Way and a more relaxed relationship to the Rom. The impact of the massing on the quality of public realm also needs particular attention. The panel also questions the proposed typologies, and notes that the prevalence of podium blocks suggests a more urban scheme than the site merits.	The initial options presented to LBH included two buildings at 14 storeys and these were reduced to 12 storeys. The overall number of buildings taller than 9 storeys have also been reduced. The quality of the public realm will be aided by the palette of materials to be used. As this is an outline application, details of materials will be secured by conditions and further detailed / confirmed in subsequent reserved matters applications.	
The aspirations for sustainability are to be welcomed, but these should be set out in specific and quantifiable targets, which can inform the fundamental design principles.	A suite of technical reports has been submitted, and subsequently updated for the December 2022 submission, which demonstrate the scheme's proposed high environmental performance.	
Respon	nse to Context	

The panel welcomes the analysis that the The scale of buildings and particularly those to the team has undertaken of the local context south was revised in later iterations of the and architectural character. However, it masterplan to better respond to context. notes that many of the precedents shown are urban in nature, and not reflective of the scheme's peri-urban setting. The panel welcomes the inclusion of Additional views have been produced to address visualisations of the scheme within its context, but would like to see additional long views to illustrate how the scheme sits within the townscape. Scale, Massing and Heights The overall quantum has reduced from 1,072 The scheme is very dense, and the panel is not yet convinced that the massing sits residential units (previous application Ref: comfortably within its context or provides P1226.20) to a maximum of 840 residential units. The scheme provides high quality public realm an effective transition from the town centre to the suburban housing to the south and and amenity space which is demonstrated in the in east. the accompanying DAS. A suite of technical reports has been submitted, The aspirations for sustainability are to be welcomed, but these should be set out in and subsequently updated for the December 2022 specific and quantifiable targets, which can submission, which demonstrate the scheme's inform the fundamental design principles. proposed high environmental performance. The panel questions whether the quantum The overall quantum has reduced from 1,072 of development proposed can generate a residential units (previous application Ref: high-quality living and working P1226.20) to a maximum of 840 residential units. environment, given the potential The scheme provides high quality public realm compromises that may be required on and amenity space which is demonstrated in the in internal and external environmental the accompanying DAS. performance. The panel feels that the proposed heights Buildings at 12 storeys have been set back from (across the site) have not yet been fully Rom Valley Way towards the inner part of the site, justified. Additional work is required to with the exception of the 'marker' building. demonstrate that the building heights do Buildings next to the school and to the main open not have an adverse impact on the site's space were reduced to 8 storeys. immediate and wider context. The panel questions the impact of the The application is accompanied by a Daylight and Sunlight Report and The Environmental Statement heights and massing on the public realm and adjacent amenity space. It would like includes information on microclimate effects. to see evidence that these are not impaired by overshadowing and microclimate effects. The articulation of the massing lacks clarity An 8 storey 'shoulder' height along Rom Valley and creates some jarring interfaces in Way was introduced in response to the height of section. The panel suggests that a the consented Ice Rink scheme, leaving one 12 redistribution of the massing, focusing storey building on this road, which is seen as a height to the north of the site and fronting 'marker' building. Similarly, a 6 storey 'shoulder' onto Rom Valley Way, would enable a was introduced towards the internal street and the smoother transition from the town centre River Rom and a number of townhouses were and create more a comfortable relationship introduced in the two blocks to the south, to with the public space along the Rom. provide a transition to the lower scale housing in this location.

#### Layout, Movement and Servicing Rom Valley Way is a very busy road and, Detailed traffic modelling was undertaken and as a major route, it will continue to be so included as part of the application to establish even with the public realm improvements necessary works required to the existing proposed. The scheme will need to signalised junction and pedestrian and footpath function comfortably within those routes so that there is no negative impacts. constraints, particularly in relation to safety of movement; dialogue with TfL on transport capacity will be essential. The proposed east-west permeability is a The permeability have been substantially enhanced. Officer are satisfied with the positive feature of the scheme, but the panel urges the design team to think improvements proposed. North south connections carefully about connections into the wider along Rom Valley Way are improved for area, giving proper consideration to onward pedestrians and cyclists, as well as routes within routes and to the safety of movement the site. A potential future east west connection beyond the red line, particularly in relation towards south street has also been set out. to Rom Valley Way. The panel feels that the makers' yard is in The ground floor was reviewed and additional the right place, but notes that only six of tracking was undertaken to include a servicing the commercial units front directly onto it. It route through the podiums of all blocks which accommodate workspace. Podium floor to floor is not convinced that this will enable an effective servicing and access strategy. heights were increased from 4.5m to 5.5m to allow and fears that tenants will simply occupy for small trucks access within the podium loading the space outside their unit, not least for parking. The panel strongly supports the intention URS has been tested and shown in illustrative use underground refuse storage, but the plans as well as further explained in the Waste detail of its design, location and servicing Management Plan. Due to challenges around will be critical. In particular, the panel feels access and maximum travel distances required, a that the stores should be serviced from the portion of the building cores will need to rely on central spine, not the secondary streets. facilities management in addition to the URS. Laybays along Rom Valley Way were removed and therefore cores of buildings fronting on to this road will require facilities management. Locating entrances to the undercroft All buildings front on this street, providing active parking on the secondary streets severely ground floors with a continuous and robust public compromises the proposed pocket parks, realm including pedestrian footway, significant and the panel would rather access was landscape and a dedicated cycle path which is in from the central spine of the development. line with Liveable Neighbourhoods and Urban Movement Study. While supportive of the ambition for a car-It is considered that an appropriate number of free development, the panel notes that spaces and drop off areas have been provided space will be needed for deliveries and, within the scheme with 44 spaces (26 residential, given the suburban location, potentially for 17 industrial and 1 car club). A management a car club. company will be used to ensure that the correct parking within the site is enforced. **Residential Typologies and Quality of Accommodation** The introduction of diverse housing The masterplan include ground floor maisonettes typologies is welcome, particularly the sitting below apartment buildings and these would

be particularly suitable for families. Later iterations

of the scheme also introduced a number of townhouses towards the southern end of the site.

to provide an even wider range of residential

family housing, and the panel urges the

design team to seek to increase this

diversity where possible.

typologies and to respond to the residential setting and lower scale in this location. The buildings have be redesigned to deliver an The panel feels that some of the units increased amount of dual aspect units - the indicated as are in fact single aspect. Alternative typologies, or the introduction of proportion of dual aspect units has been increased deck access, could be considered in order with a target to achieve a minimum of 65% dual to reduce the number of single aspect aspect units across the scheme, and single aspect dwellings provided. North West facing units minimised. This helps to achieve adequate daylight and natural ventilation to the majority of dwellings. This level is considered reasonable in the context of the site. Officers will continue to improve on this as part of the reserved matters. Further articulation of massing and additional The panel feels that it is inappropriate to locate townhouse or maisonette typologies typologies of homes were introduced (such as deck access flats) in order to increase the number fronting onto Rom Valley Way, given scale of dual aspect units. Potential for maisonettes and and access issues. townhouses was maximised, particularly along the River Rom frontage and to the south of the site. **Public Realm and Landscape** Given the proposed density and range of This was taken on board by the design team and uses on the site, the public realm will have the open space to the north-east of the site has to work very hard. A clearer hierarchy for been increased in size and now accommodates the spaces needs to be defined, and this the majority of play space requirements for the should be captured in the design code. site. The character of each of the spaces had also been developed, having a Local Park, a Forest Park and an Ecology Park, along the River Rom. The panel notes that the Rom is a key The River Rom restoration has been a central part asset of the site and it is encouraged by of the vision for this site, which has the opportunity the intention to step down to the river. It to bring forward approximately 400m long river would like to see further opportunities edae, within the longer corridor which stretches for doing so explored, with the landscape from the Bridge Close site and leads on to Grenfell design drawing the greenery along the Park to the south, making it one continuous Rom into the scheme. river amenity with proposed routes for pedestrians and cyclists. Close engagement with the EA (EA pre-app) has been undertaken to establish the validity of the landscape proposals and to consider in detail the agency's maintenance access requirements to the river. Conclusions from this engagement have been integrated into the proposals and fully documented. The existing stock of trees and retained groups The panel would like to see an analysis of the existing vegetation along the River have been highlighted in the parameter plans and Rom, with as many of the trees as possible included in landscape proposals. The panel feels that the river side space An updated technical note has been produce with could be more generous towards the north close liaison with the EA (through their pre-app of the site, given the heights of the process). This details a stepped access with adjacent buildings. Detailed sections,

illustrating how the buildings relate to the river and the landscape along it, will be critical to understanding the likely success of the scheme.	increased naturalisation of the River Rom. The EA has raised no objection to the application.
The public realm is currently fragmented and is also likely to be compromised by vehicle movements and servicing. The panel would therefore like to see options explored for consolidating the public realm into a single, meaningful space.	The River Rom restoration has been a central part of the vision for this site, which has the opportunity to bring forward approximately 400m long river edge, within the longer corridor which stretches from the Bridge Close site and leads on to Grenfell Park to the south, really making it one continuous river amenity with excellent routes for pedestrians and cyclists.
Careful landscape design and planting will be necessary if the makers' yard is not simply to become a car park.	The Makers' yard landscape proposals have been progressed to build on its function as a working hub, providing enough hardscape as necessary but also introducing greenery. The ground floor layout was updated to suggest larger units where access to the yard is direct. Options for different sizes of units and different strategies for allocation were added to the Design Code.
The panel notes that the podium courtyards appear to relatively small and overshadowed, and this may require further thought as the design progresses.	The blocks towards Rom Valley Way have stacked workspace units and/or articulated roofs to the south of the courtyards to create a strong active frontage and provide enclosure to the courtyard space without overshadowing it. The most southern block has a maisonettes accessed from the courtyard above the ground floor workspace units with the same aim of providing sufficient enclosure and frontage without adding shadow on the residential amenity at podium level.
The panel feels that the proposed central spine has the potential to be successful, but this will depend upon the detail of the landscape design. In particular, the width of the street could be tightened to create a more intimate streetscape.	Key dimensions, materials and other design instructions are 'locked in' for future reserved matters applications through the Parameter Plans and the Design Code.
The panel notes that this central spine suggests the extension of a continuous route from the town centre, through Bridge Close and the Homebase site. However, its termination at the southern end of this site is not recognised and the panel asks that the design team give some thought to how this could be made more meaningful.	Further detail was added to the landscape proposals and captured in the Landscape Design and Access Statement. Also, key dimensions, materials and other design instructions are 'locked in' for future reserved matters applications through the Parameter Plans and the Design Code. The enhancements to the River Rom have been designed so a seamless link can be made with the adjacent plots of land.
The panel notes that the massing meets the requirements for sunlight in external space, but would like to see further detail, at different times of the year and of the day, to ensure that specific uses, such as play, are located in the most appropriate places.	An updated daylight / sunlight study is included within the supporting documentation.

Much greater detail is required on the approach to play provision within the scheme, demonstrating a clear understanding of how this will complement the play offer in the wider area. Crucially the outline application must demonstrate the achievability and quality of these spaces relative to the amount of development proposed.

The design team have worked closely with GIA, testing the scheme and producing iterative design options to make sure all open spaces pass minimum BRE standards, noting that achieving those standards for a couple of public open spaces is challenging.

# **Sustainability and Carbon**

The panel welcomes the aspirations for environmental performance but would prefer to see specific and quantifiable targets, particularly for energy and carbon, to inform the key design decisions and to make sustainability integral to the scheme. An energy strategy should be developed to ensure that the low-carbon ambitions that have been set out are delivered in practice.

Details are included within various submission documents and the Design Code. Details will be confirmed via conditions and future reserved matters applications. There is also a Carbon Offsetting contribution required.

5.6 Following previous Pre-App and QRP comments, the design team attended a series workshops / meetings with Council urban design officers to address previous concerns raised. Through this process the design team made significant updates to improve the quality of the scheme. Urban design officers are satisfied that these updates have created a scheme of acceptable quality at this stage, which integrates appropriately within the surrounding context.

Summary of SPC Comments and Response from Applicant – 21 July 2022						
SPC Comment	Applicant Response	Officer Remark				
car parking provision and details of priority justification of uses on site.	A total of 44 car parking spaces will be provided. This will include 26 resident blue badge holder bays and 17 employment bays (incl. 1 disabled bay). The scheme will also have a Car Club space. The proposals reflect the council's Strategy & Concept Design for Rom Valley Way and are supported by the GLA. Active travel (walking and cycling) will be promoted, and a Car Club space will be provided. In accordance with the London Plan, blue badge parking will be provided for residents at 3% (26), whilst 5% (1) of the workplace parking will also be for disabled use.	rating. The level of parking proposed is in line with London and Local Plan policies.				
Impact on local roads	An assessment of impact from the development on the surrounding transport network has been undertaken, and it will result in a reduction in the number of vehicle	Both TfL and the Highways Authority have no fundamental objection to the proposal. All highways mitigation measure				

	La la la mara de la	
	trips that will benefit the local road network, and the hospital.	are secured by S106 legal agreement and conditions.
	All parking spaces will have electric charging points, despite the London Plan only requiring a minimum of 20%.	This exceeds policy and is compliant.
Affordable housing - a continued concern about the unit mix for the scheme and the low level of 3 bed units with reassurance that the mix proposed was right for the borough's needs – further information was requested	A 11% (by habitable room) affordable housing has been offered which is split between 70% Social Rent 30% Intermediate. Of the social rent 10% will be for 1 Bed 2P, 40% will be for 2 Bed4P, 40% will be for 3 Bed 6P and 10% will be for 4 Bed 6P.	secure the most number of affordable units at a mix which best meets the Council's identified housing need.
		The mix of private and affordable units would have to be carefully balanced in the round of the application.
	designed to provide continuity to the existing businesses on the site. The new commercial space includes 5.5m floor to ceiling accommodation with roller shutter doors and 3 phase electricity, where needed. It is serviced by 16m deep yard space. It is not designed as office space.	A plan has been submitted which shows the industrial units which feature mezzanine area, which accounts for 23% of the total industrial floor space.  The phasing has been amended to allow there to a minimum of 3,000 sqm of industrial floorspace on site at all times throughout the development.
businesses	the plans and how they can be re- housed within the new commercial	The applicant has confirmed that 3,000 sqm of industrial floorspace will be available at all times for allow re-housing of existing businesses.  The mechanism(s) for retaining current businesses would be secured by a suitable planning condition.
Justification of approach with the height and size of the buildings proposed	The proposed building heights range from 3-12 storeys. Since we	The height, massing scale as contained in the Parameter

	presented the scheme to the SPC, a decision has been made to reduce the height of: The building adjacent to the school reduced by 2 storeys from 10 to 8, with a further reduction to 6 storeys to the part of building closest to the River Rom. The building next to the main open space and adjacent to the River Rom and South Street reduced by 2 storeys from 10 to 8 with a further reduction to 6 storeys to the part of building closest to the River Rom.	officers.
Increased play spaces and biodiversity	The proposals include a series of ecological enhancements to achieve a positive Biodiversity Net Gain across the site. The scheme has been developed with consideration for achieving Net Zero Carbon in line with London Plan target of 2030. Building designs will reduce the building energy demand, and there will be use of air source heat pumps and solar panels on roofs.  Once complete the site will be far	The proposal provides policy space requirements for open space. The applicant proposes an uplift in space and this also ensures that the age requirement for play spaces can be achieved within the site.  The Design Code now states that 'An overall minimum site area percentage of open space of 26% must be secured, including public realm and streets.'
Commitment for maintenance of public realm and link connection	continue to manage the River	An indicative bridge design has been submitted which shows a link can be created to South Street over the River Rom.
Further understanding around deliveries with this being a mixed use site	Management Plan will assist with the coordination of deliveries at the site for all proposed uses.	DAS shows movements on the western side of the site adjacent Rom Valley Way where there would be a combination of residential, industrial and school servicing would take place. Access routes link parking areas, makers' yard and links to Rom Valley Way where

		new/improved junctions would be secured by condition and s.106 Agreement. A Delivery and Servicing Management Plan can be secured by planning condition.
Air Quality – monitoring possible for pre and post construction	supported by an Air Quality Assessment which will detail the	No fundamental objection raised by Environmental Health and conditions have been requested to mitigate an effect on air quality.
Best practice around demolition and best use of materials and recycling	will need to be approved by the Council prior to any works commencing. This will not only	Planning conditions relating to demolition and recycling can be secured by planning condition to ensure best practice if followed.
Members would welcome a the provision of a GP surgery	A considerable payment towards improving local infrastructure and services will be made, which will include money towards increasing local health provision. We are currently exploring the potential for the development to	A contribution to the NHS can be secured by S.106 Agreement which is best mechanism to meet health demand in the area.  The NHS have not requested any health provision on site.
Access and improvement to Grenfell Park	The masterplan has a number of places young people can socialise	adequate play provision can be achieved on site.

	will be the subject of a significant CIL charge. Some of this money can therefore be used to upgrade facilities at Grenfell Park and/or other local parks and open spaces.	
Timing of construction in relation to other schemes	any works commencing. The applicant team will work with the Council to agree a Construction	It is agreed that noise, disturbance and affect on the local road network can be appropriately managed through a CEMP secured by planning condition.

5.7 Following previous Pre-App and QRP comments, the design team attended a post submission meeting with Council urban design officers to address previous concerns raised. Through this process the design team made updates to improve the quality of the scheme. Urban design officers are satisfied that these updates have created a scheme of acceptable quality that integrates appropriately within the surrounding context.

# **Environmental Impact Assessment (EIA)**

- 5.8 The development falls within the thresholds set out in Schedule 2 of the Town and Country Planning (Environmental Impact Assessment) Regulations 2017 (the EIA Regulations), whereby an EIA is required for the purposes of assessing the likely significant environmental effects of the development. A Scoping Opinion was issued by the Council on the 3<sup>rd</sup> July 2021, commenting on the approach and methodology for assessing the impact of the following environmental topics:
  - Transport;
  - Air quality;
  - Noise and vibration;
  - Ground conditions;
  - Water:
  - Ecology;
  - Wind;
  - Landscape, townscape and visual amenity;
  - Socio-economic;
  - Archaeology;
  - Waste management; and
  - Climate change and renewable energy.
- 5.9 An Environmental Statement (ES) has been submitted as a supporting document to the application, which includes environmental information under the above topics. Officers are satisfied that this complies for the purposes of Regulation 3 of the EIA Regulations and detailed consideration of this information is undertaken in the below appraisal sections.

# **Community and Stakeholder Engagement**

5.10 A Statement of Community Involvement (SCI) accompanies the application and this document explains the programme of public consultation and community engagement carried

out prior to the submission of the application. As part of its programme of community engagement, the applicant has initiated a number of public consultation exercises. This included:

- Newsletters (4272 copies of the newsletter were posted to residential properties and businesses) providing information about the proposed development and directions to a dedicated website where they could see more information;
- Emails were sent to local politicians, providing them with details of the proposed development and offering them a virtual presentation of proposals;
- Survey of business tenants on the Romford Seedbed Centre (April 2022);
- Online public consultation (May 2022);
- Physical public exhibition events held at the Seedbed Centre, Romford. 14th May, 10am
   2pm and 16th May, 2pm 8pm;
- Consultation contact phone number, email address and Freepost address a way for residents, businesses, and other local stakeholders to raise questions, provide feedback and request more information;
- Hospital trust engagement (June 2022);
- Article in local Romford Recorder, including follow up article post consultation (May and June 2022); and
- Strategic planning committee developer presentation (July 2022).
- 5.11 The applicant's response to the issues raised in the course of the public engagement contained in the SCI is as follows:

# 1. <u>Justify the approach in relation to massing</u>

The site presents the opportunity to deliver much needed homes in a sustainable location. The proposed building heights responds to the emerging context of the site such as the consented scheme on the former Ice Rink which will bring forward buildings of up to 12 storeys along Rom Valley Way. It is also in line with initial proposals seen on the Homebase site to the north, which is in pre-application stage, albeit not as progressed. Within the site, we have taken into consideration the existing context towards the east and south and have lower heights to respond to existing properties.

# 2. Confirmation of heights of the tallest buildings

The proposed building heights range from 3-12 storeys. Since the applicant team presented the scheme to the SPC, a decision has been made to reduce the height of:

- The building adjacent to the school reduced by 2 storeys from 10 to 8, with a further reduction to 6 storeys to the part of building closest to the River Rom; and
- The building next to the main open space and adjacent to the River Rom and South Street reduced by 2 storeys from 10 to 8 with a further reduction to 6 storeys to the part of building closest to the River Rom.

# 3. <u>Explanation of what impact the proposed buildings will have on nearby residents, including the houses on South Street</u>

The buildings and layout have been designed to ensure that they will have little impact on nearby houses. The distance and site layout will ensure that current residents are not unduly affected by overlooking, daylight/sunlight/shadowing or noise impacts. A full daylight, sunlight and overshadowing assessment has been undertaken by Gordon Ingram Associates. The resulting report confirms that the scheme meets the relevant tests and is policy compliant in relation to the residential properties on South Street, having minor impact on these from a daylight and sunlight perspective.

# 4. Concern with the impact of parking on nearby streets

As part of the proposed development, a number of measures would be implemented to discourage private vehicle use and encourage sustainable modes of travel. These include:

- The provision of a travel plan
- Parking restrictions & exemption from obtaining a parking permit
- Inclusion of Car Club vehicle
- Disabled use parking only for residents
- Operational parking only for the employment use
- Electric vehicle charging facilities
- Cycle parking and route infrastructure improvements
- Potential new bus stop and pedestrian crossings

Whilst there are already a variety of restrictions (red/yellow line road markings and CPZs) present on the streets surrounding the site, to address and mitigate any potential parking overspill, a contribution towards further consultation/assessment/implementation of a local Controlled Parking Zone could also be considered.

# 5. <u>Timescales for demolition</u>

Subject to obtaining outline planning consent, the applicant team will be looking to start work in 2024. This will allow time for detailed planning consent to be granted for the first phase.

# 6. How will the phasing of the development work?

A phasing plan has been prepared to demonstrate how the scheme could come forward. A key focus on this is ensuring that the existing businesses can continue to trade without having to find alternative premises whilst demolition and construction is taking place.

# 7. How many jobs will be provided directly and indirectly through the development? Over 4 years of construction the development could support around 550 full time equivalent jobs, with construction creating up to £16.2m of local economic value for the Landon Berough of Hayering. Once built the development has the potential to

the London Borough of Havering. Once built the development has the potential to support around 90 full time equivalent jobs including 45 in the primary school.

#### 8. How is biodiversity being considered?

The proposals include a series of ecological enhancements to achieve a positive Biodiversity Net Gain across the site. The scheme has been developed with consideration for achieving Net Zero Carbon in line with London Plan target of 2030. Building designs will reduce the building energy demand, and there will be use of air source heat pumps and solar panels on roofs. Once complete the site will be far greener than it is currently, with an increase in trees and plants and enhancements to the local biodiversity.

# 9. What play space is being made available for residents?

The average sqm per home of play space averages out as approximately 4.1m2 for each of the new homes. The scheme as submitted provides the following play provision:

- 1,712 m<sup>2</sup> of 0-4yrs play space
- 1,227 m<sup>2</sup> of 5-11yrs play space

• 193 m<sup>2</sup> of 12-18yrs play space

Throughout the site will be a Play Park with play equipment, a Forest Park with natural play features and an Ecology Park where children can play and learn about nature. Other parks within a five-minute walk include Old Church Park, Jubilee Park, and Park Lane Recreation Ground.

# 10. Will there be 18-24 year olds relax and play?

The masterplan has a number of places young people can socialise and relax. Grenfell Park and Old Church Park are a short walk away and provide larger open spaces where young people can play sports and get closer to nature. Three additional pedestrian crossings on Rom Valley Way - and the new routes delivered by the proposals - create more direct and safer connections to these spaces.

# Changes made to the scheme as a result of Public Consultation

- Overall height reduced across scheme
- Break down of the massing
- Creating safer access / links to Grenfell and Old church Park
- A central Park
- Slight increase in Parking

#### 6.0 CONSULTATION RESPONSE

- 6.1 Statutory and Non Statutory Consultation
- 6.2 A summary of the consultation responses received along with the Officer comments

#### **Greater London Authority Stage 1 Response** (28-04-22)

6.3 London Plan policies on social infrastructure, housing, affordable housing, urban design, transport and sustainable development are relevant to this application. The proposed residential-led mixed use redevelopment is considered to be supported by the GLA subject to a number of matters being resolved:

#### 6.4 The GLA detail:

'The proposed development of the site to demolish the existing industrial and commercial buildings and deliver a mixed-use residential-led development is supported in line with Policies E7, H1 and S3 and Objective GG2 of the London Plan. However, a number of matters require further consideration as raised in this report, including maximising industrial floor space on the site, the school design, the suitability of the site for a tall building, and the proposal following the Viability Tested Route.'

- Re-provision of industrial floor space: in order to meet Policies E4, E6 and E7, the applicant should demonstrate that the scheme is coming forward in accordance with a plan-led approach. In the absence of any site-specific policy relating to this site, to do this, the applicant will need to demonstrate that the proposal meets the requirements of Policy 20 of the Havering Local Plan.
- 6.6 In terms of quantum of replacement industrial floorspace, London Plan policies also make clear that redevelopment of LSIS to facilitate other uses should only take place in conjunction with an intensification of industrial use to provide additional industrial capacity. Whilst it is

- proposed to replace the floorspace of the units currently in industrial use within the LSIS, this does not represent any intensification.
- 6.7 Furthermore, given the new industrial floorspace is proposed to be directly co-located underneath residential uses it would be limited to only very light industrial uses, and thus reduces the notional capacity. In this arrangement, it is considered that a greater amount of floorspace is necessary to demonstrate true intensification. These matters must be further addressed in revised proposals prior to an application being submitted.
- Affordable Housing: At the meeting, the applicant indicated that only 20-30% affordable housing would be achievable based on the scheme presented, with the tenure split unclear. This falls significantly short of expectations and would not be supported in principle. Every effort must be made, e.g., through optimising the design of the scheme and also exploring grant funding, to increase the level of affordable housing that could be delivered on the site. If a threshold level of affordable housing is not achieved, then the application would have to follow the Viability Tested Route, and GLA officers would robustly scrutinise the applicant's viability evidence with a view to maximising the affordable housing delivery.
- 6.9 <u>Tall buildings:</u> As the Romford Masterplan has not yet been published, or any development plan document that designates the site as being potentially suitable for tall buildings, there is currently a potential conflict with Policy D9.
- 6.10 Visual Impacts: there are concerns over the potential monotony of the continual street wall height and whether greater variation should be introduced. Further streetscape testing should be undertaken and consider dynamic viewpoints at different viewing points along Rom Valley Way. Townscape studies and solar testing should continue to be undertaken to inform the development of the spaces fronting the internal spine road. Daylight, sunlight, and visual impact testing on the River Rom and surrounding private amenity spaces should be reviewed.
- 6.11 There is limited height variation between the two 10 storey buildings adjacent to the school. There may be an opportunity to reconfigure this part of the masterplan to co-locate the main open space with the school.
- 6.12 The southern end of the site is in a key location that marks the start of the increased density as taller buildings which continue as one moves north. The six-storey element in this location currently has a slightly awkward geometry which creates a suboptimal ground condition with a poor relationship between the proposed ground floor uses, the bridge and the open space.
- 6.13 Given its prevalence on Rom Valley Way when travelling from the south, there is an opportunity for a building in this location to become a local landmark. This may also bring floorspace "breathing room" to allow some of the other buildings to reduce in height slightly. Given this is expected to be an outline application, the future design code is of paramount importance.
- 6.14 Environmental Impacts: Presentation of relevant sunlight and daylight analysis should be undertaken on the proposals as well as the surrounding context and used as a design tool rather than final assessment method. Shadow studies should help to demonstrate conditions at the winter solstice (when the sun is lowest in the sky) which represents the 'worst case' solar access scenario. Following this, detailed solar insolation assessment in line with BRE guidance / British Standards should be undertaken. Year-round improvements to maximise direct sunlight, particularly in the winter months, are paramount to ensuring their continual year-round use.

- 6.15 Given the height of the building, the applicant will need to carry out wind microclimate assessment to avoid any tunnelling effect between the buildings and not the open space at ground floor level.
- 6.16 <u>Riverside Route:</u> The alignment of the route merely seems to run parallel to the built form, with little reference to place. There is an opportunity to provide a more organic and natural route that follows the meanders of the river.
- 6.17 Further information on any engagement with the Environment Agency should be provided. Officers query whether engagement with the Canal and River Trust has been undertaken.
- 6.18 A new connection across the river would bring notable strategic benefit, for example accessed from The Maltings. This would help improve the connection between the employment spaces and school to the surrounding residential areas.
- 6.19 Industrial Floorspace: Further engagement with prospective tenants should continue. Officers query whether a more appropriate approach might be to simplify the industrial provision and access by providing an internalised route which provides direct vehicular access to the rear of each of the industrial tenancies. It is noted this would reduce the size of the Makers Yard, but this would allow for additional green infrastructure / open space for residents.
- 6.20 <u>Visual Impacts:</u> It is understood there is an intention to create a layered approach to the streetscape with the 8 storey shoulder elements fronting Rom Valley Way. However, there are concerns over the potential monotony of the continual street wall height and whether greater variation should be introduced. Further streetscape testing should be undertaken and consider dynamic viewpoints at different viewing points along Rom Valley Way.
- 6.21 <u>Fire Safety:</u> In line with Policy D12 of the London Plan the future application should be accompanied by a fire statement, prepared by a suitably qualified third party assessor, demonstrating how the development proposals would achieve the highest standards of fire safety, including details of construction methods and materials, means of escape, fire safety features and means of access for fire service personnel.
- 6.22 Further to the above, Policy D5 within the London Plan seeks to ensure that developments incorporate safe and dignified emergency evacuation for all building users. In all developments where lifts are installed, as a minimum, at least one lift per core (or more subject to capacity assessments) should be a suitably sized fire evacuation lift suitable to be used to evacuate people who require level access from the buildings.
- 6.23 <u>Transport:</u> All highway works including any crossings proposed must be accompanied at application stage by a Stage 1 Road Safety Audit (RSA) and any signal changes preassessed by the TfL Signals team. TfL expressed concern about the inadequate modelling for the previous application (and this was related to one of the Council's resolved reasons for refusal); the applicant has applied for a TfL pre-application meeting which should enable modelling to be undertaken in line with TfL requirements.
- 6.24 <u>Sustainability:</u> The applicant should submit a whole life-cycle carbon assessment to the GLA as part of any planning application submission, following the Whole Life-Cycle Carbon Assessment Guidance and using the GLA's reporting template. The applicant will also be conditioned to submit a post-construction assessment to report on the development's actual WLC emissions.
- 6.25 The number of matters that require further consideration include the suitability of the site for a tall building, and the proposal following the Viability Tested Route. The future application

will need to address the issues raised in this report with respect to **urban design**, **affordable housing**, **fire safety**, **transport**, and **sustainability**.

6.26 <u>Recommendation:</u> the application is supported but there are a few remaining issues that require further consideration.

# **Transport for London (TfL)**

- The applicant should clarify the width of the new footway it is intending to provide along the south of its RVW frontage, where there is no footway currently.
- TfL seeks further detail, including more explicit connections to link with the cycle network now and for the future. It supports the Council in progressing these important mitigations in conjunction with its own plans to improve walking and cycling opportunities in Romford Town Centre especially through its Movement Strategy. The applicant proposes two additional pedestrian/cyclist crossings across Rom Valley Way which it says will align with the latter's intended aims.
- It cannot be assumed that there would be no car driver trips from the housing and clarification is sought.
- TfL Signals team will need to be consulted at the next stage. The development on the Former Ice Rink site on the opposite side of Rom Valley Way would provide SCOOT loops under the carriageway to further aid the flow of traffic at a future point when the Council will be leading a redesign of the junction.
- The highway proposals for the scheme include for a segregated footway/cycleway along the eastern side of Rom Valley Way and two further standalone signal-controlled pedestrian and cycle crossings. TfL seeks to discuss further the validation of the modelling outputs undertaken in support of these changes with the applicant, and to better understand the healthy streets benefits before it can conclusively comment.
- To ensure future road safety, the design for highway and road safety improvements has been adjusted acceptably to accord with the recommendations in a 2022 Revised Stage 1 Road Safety Audit. The additional lay-by on RVW that TfL raised concerns about at pre-application stage have been removed from the design. Highway improvements will be secured through a s278 agreement with the Local Authority.
- TfL notes the plans for the new bus stop are illustrative and to be clear, TfL's position for the foreseeable future is that, if provided, the stop would not be used by bus services.
- The proposed cycle parking quantum (1,550 spaces) exceeds the minimum London Plan quantum requirements but there is insufficient demonstration that qualitative LCDS standards as also required by London Plan Policy T5 have been met across all land uses, or that an excellent arrival experience and safety features for design/use of cycle storage have been provided. There is no mention in the TA of end-of-journey facilities (showers etc) nor of the minimum 5% spaces required to be oversized for adapted and cargo bikes. Whilst this is an Outline planning application, cycling detailing is sought at this stage because a condition is insufficient to ensure sufficient space has been designed in, as this is difficult to alter at a later stage. Pending further information and discussion, TfL is not able to support the cycle storage provision.
- TfL considers the highly accessible location of the Site would support zero commercial spaces (excepting Blue Badge), given they will encourage unsustainable commuting patterns. TfL seeks further justification against policy and clarification on any proposed operational parking.
- The applicant should contribute to implementing a CPZ in the area, to support the necessary legal agreement to restrict future residents from obtaining on-street parking permits and the framework Car and Cycle Parking Management Plan (CCPMP) provided secured by condition for approval of detail.

- EVCP would be provided to meet London Plan standards. However, given the small number of spaces and especially those for disabled persons, we encourage that all have active facilities from the outset. Any operational parking should have rapid charging.
- Residential refuse will be collected from within the Site via an underground refuse system, further detail to demonstrate the safety and convenience of pedestrians and other road users is maintained will be submitted as Reserved Matters.
- A TP for each of the uses, CMP and DSP should be appropriately secured and should coordinate with those for the adjacent school development.

TfL conclude that the applicant has achieved an improved design and very low car development which will re-balance the environment away from car domination. Cycle parking is not demonstrably designed to meet policy. Improvements within the wider area need further work coordination with other developments in the area (notably the adjacent school proposal), A commitment and liaison with the Council which has its own plans, will be necessary.

Officer comment: The RVW footway is outside the red line boundary and not within the scope of the project. However, improved pedestrian crossings and cycle provision linked to proposals will help to create a more accessible pedestrian network. There are connections to link with the cycle network which achieve the aim of improving walking and cycling opportunities in Romford Town Centre especially through its Movement Strategy, The LPA does not necessarily agree with zero parking for commercial space as some commercial provision would help retain existing businesses.

#### **LBH Education**

- 6.27 This proposed development is expected to generate 138 early years children places. The Havering Childcare Sufficiency Report 2023 2027, states that there is sufficient early years places available in this ward.
- 6.28 The proposal will generate 136 primary aged children. We are projecting a deficit of school places in Romford areas from 2023/24. We therefore seek financial contribution towards the cost of creating the additional school places required as a result of this housing development.
- 6.29 The proposal is expected to generate 38 secondary aged children. There is a projecting deficit of school places in the Central planning area from 2026/27 onwards.
- 6.30 Therefore, a financial contribution towards the cost of creating the additional school places is required as a result of this housing development. There is sufficient post 16 places available in Havering.
- 6.31 In summary, the proposed housing will generate an additional, 136 primary aged children and 38 secondary aged children in an area where we are projecting a deficit of places.
- 6.32 Therefore financial contributions towards the cost of creating additional primary and secondary places are required to meet expected demand from the new housing as follows:

Phase	Child Yield	Cost per place	Total contribution
Primary	136	£18,114	£2,463,504
Secondary	38	£23,548	£894,824
Total			£3,358,328

Officer comment: Attention to drawn to the heads of terms where this application is linked to P2071.22 which is for outline consent for the erection of a two form entry primary school which would meet the education shortfall. The remainder of a shortfall would be fulfilled by CIL.

- 6.33 **LBH Highways** No fundamental objection. Consider the use of URS in a future scheme, demonstrate how the school will be serviced. Web-based Connectivity Assessment Toolkit indicates that the public transport accessibility level (PTAL) is rated as 6a, which is considered to be excellent. The pedestrian network and the cycle accessibility through the site has been improved greatly and therefore, it is a welcome improvement. Trees along the highway on footways gives a perceive narrowing of the carriageway. This would also help create a perception of a cooler street. The inclusion of the trees to reduce speeds, is welcomed.
- 6.34 **LBH Environment Health (Noise)** Havering have considered the noise report submitted in support of the above application, recommends conditions to be attached and enforced.
  - Officer comment: Noted and appropriate condition and informatives recommended
- 6.35 **LBH Environment Health (Contamination)** Recommend standard contaminated land as a precautionary conditions should approval be granted.
- 6.36 **LBH Environment Health** (Air Quality) The development is located within a designated Air Quality Management Area (AQMA) due to high concentration of nitrogen dioxide and particulate matter. Based on the submitted Air Quality Assessment, no fundamental objection to the proposal subject to condition.
  - Officer comment: Noted and appropriate conditions and informatives recommended.
- 6.37 **Place Services (Ecology)** We are satisfied that there is sufficient ecological information available for determination of this application. No fundamental to the proposal subject to applicable conditions.
  - Officer comment: Noted and appropriate condition and informatives suggested.
- 6.38 **LBH Landscaping** Havering are satisfied that the proposed level of tree planting, subject to further details coming forward regarding species and installation size, believe the provision to be sufficient. We welcome the spatial structure and landscape principles and generally have no objections to the landscape concepts proposed. The submitted Design code provides a framework of control to inform any future reserved matters application.
  - Officer comment: Noted and appropriate condition and informatives suggested.
- 6.39 **LBH Heritage Consultant** The proposed development is not considered to affect any statutory listed building or Conservation Area.
- 6.40 **LBH Waste Management** The waste refuse and recycling arrangements are acceptable in principle, however, there will need to be staff onsite to transfer waste from bin stores to URS. It is noted they are planning ahead for food waste collections but there is no current process in place for a food waste collection service. Although this is being considered it is some time off of a system being place. With URS collections it is vital that the vehicle has full access to the site so that the vehicle can pull up alongside the URS with stabiliser legs extended so the collection can take place. Parking restrictions will need to be in place. LBH only collect residential waste so we do not provide commercial waste collections

Officer comment: Noted and appropriate condition and informatives suggested.

- 6.41 **NHS (CCG)** The HUDU Planning Obligations Model has been used to calculate the cost of mitigating the impact of the development on local health infrastructure through providing additional capacity. This is in line with the London Plan (2021) which sets out the HUDU Model as the methodology to be used by boroughs. This calculates the cost of mitigation as up to £2,913,731. The NHS confirmed that no medical space is required on site.
- 6.42 **British Gas (Cadent)** There is apparatus in the vicinity of the site which may be affected by the activities specified. The LPA should inform as soon as possible, the decision your authority is likely to make regarding this application. If the application is refused for any other reason that the presence of apparatus, we will not take any further.
- 6.43 **London Fire Brigade (Water Officer)** confirm that no additional fire hydrants are required and no further action is required by our office. We are happy for the works at this site to go ahead as planned.
- 6.44 **Environment Agency** Pre-app discussions / direct engagement with the applicant have been on-going and as result no objection has been raised to the scheme subject to conditions securing a buffer alongside the River Rom, submission of a landscape and ecological management plan, submission of detailed bridge design and method statement encompassing all proposed works to the Rom water course and buffer zone.

Officer comment: Noted and appropriate condition and informatives suggested

#### 6.45 **Thames Water**

<u>Waste</u> – There are public sewers crossing or close to the development. The proposed development is located within 15m of a strategic sewer. Request a condition to be added to any planning permission in relation to piling.

The site is also affected by wayleaves and easements within the boundary of or close to the application site. Thames Water will seek assurances that these will not be affected by the proposed development. The applicant should undertake appropriate searches to confirm this.

<u>Combined Waste Water</u> - Thames Water have no objection based on the information provided.

Foul Water - Thames Water have no objection based on the information provided.

<u>Surface Water</u> - No objection based on the information provided that surface water will not be discharged to the public network.

We would expect the developer to demonstrate what measures that will be undertaken to minimise groundwater discharges into the public sewer.

- 6.46 **Designing Out Crime Officer** No fundamental objection subject to conditions.
- 6.47 **Historic England (GLAAS)** Site is located within an area of archaeological interest (Archaeological Priority Area) as identified in the Local Plan (76310 Oldchurch). Recommend Archaeological Conditions, a two stage approach that could provide an

acceptable safeguard. This comprises firstly evaluation to clarify the nature and extent of surviving remains followed by, if necessary by a full investigation.

Officer comment: Noted and appropriate condition and informatives suggested.

- 6.48 **HSE** Insufficient fire safety information available in relation to the outline planning application. HSE unable to comment in full on the outline application. Recommend that should the LPA be minded to grant permission for the hybrid application that they strongly recommend the following:
  - The planning permission is subject to a suitable condition requiring the submission of a satisfactory fire statement with any reserved matters application; and
  - That HSE (Planning Gateway One) is consulted in conjunction with the Local Planning Authority's consideration of any reserved matters application.
- 6.49 HSE detailed in an email dated 28th June 2023 that they confirmed that they have read the fire strategy document was reviewed and that there was no fire statement but due to it being an outline application then a fire statement was not required.

#### 7.0 LOCAL REPRESENTATION

- 7.1 The application was advertised via a Press Notice and Site Notice displayed at the site for 21 days.
- 7.2 A total of 188 notification letters were sent to neighbouring properties regarding this application.
- 7.3 17 neighbour representations (3 support and 14 objection) have been received via the Council's consultation process.

# Representations

7.4 The following issues were raised in representations that are material to the determination of the application, and they are addressed in substance in the next section of this report:

#### Support

- A great looking scheme for much needed housing
- Due to overpopulation people are struggling to be homed
- Add value to the local community and economy
- Support provision of more new homes; will improve the area.
- Will help to address housing shortages and affordability, providing more options for people looking to buy or rent a home.
- It is too hard for any young people for affordable homes in Havering.
- Havering currently has a shortage of housing to meet the needs of the population which has caused a large rise in the house prices in the area.
- Romford is also a growing area within Greater London and an increase in the population will lead to an increase in demand for goods and services supporting local businesses.
- This scheme will potentially have a great social as well as environmental impact upon this area concerned
- Generally in favour of the local school and its position within the development.
- Generally in favour of keeping some of the site as open space and inserting more trees and plants to soften the site. More trees should be planted to screen South Street to enable more privacy.

# Objection

- Area too overcrowded and overpopulated
- Negative impact to public services the more we build the less access to schools, doctors, hospitals. Too many "homes" and not enough infrastructure to support it.
- Increase in traffic being detrimental to hospital with ambulances getting stuck in traffic.
- The high rise will take out natural sunlight from gardens on South Street and some adjacent apartments.
- Excessive density; overdevelopment of site
- Proposal will add to the congestion in the area
- Concerned about the modular build design
- There is little greenspace provided and no education or healthcare provision. Where do the inhabitants go to schools or which healthcare services can they make use of.
- Poorly designed development with a lack of open space
- Poor circulation within the public realm
- Scale, bulk Scale, bulk and general vast size of this development needs to be scaled back.
- Plans are far too intrusive and invasive to nearby properties and will impact way of living.
- Plans are overly aggressive in scale and will have a large detrimental impact on quality
  of life living conditions this would also not just be me but the entire South Street
  residential houses.
- Concerned regarding privacy. Currently there are no overlooking properties to the rear of our property, and this would instantly change. A bedroom is situated in the rear of the property and we will find relaxing in our garden space more difficult due to the potential for being overlooked and increased noise levels.
- Something of this size, with resident balconies and a structure of such vastness that it is completely out of scale to the immediate surrounding properties along the South Street side
- Domination of the skyline along the entire length of South Street, and on the ring road of Thurloe Gardens, Oldchurch Road and Rom Valley Way.
- Its presence and the activities that it will allow (new residences go about their lives, more traffic, increased noise etc) will have the side effect of affecting the quality of life of those existing residences neighbouring the site along South Street.
- Sunlight and shadowing some properties will be severely impacted (not only my garden), but also potentially inside my home, especially during the winter months. Block B signifies the school's own bulk and size showing shadowing in red which will in turn reach my property. The block next to it and in front are even larger.
- Impact to views at the rear and impact to heritage along South Street.
- Materials outlined are not in keeping with local architecture.
- Lack of car parking spaces for residential and industrial units proposed increase to traffic, noise air pollution and illegal parking.
- Impact to biodiversity from gardens along South Street development limiting wildlife access to South Street. Wildlife impacts to bats and Stag beetles.
- Air, noise and security issues along South Street both during and after construction.
- Number of units high for the area and size of site number of flats not required, more family homes are needed
- Over development of the town centre

#### Romford Civic Society -

- In favour of the restoration of the River
- Welcomed and appreciated the engagement with the community and interested groups
- Flooding of the River Rom / location of residential units so close to the river
- Active shop fronts along the River Rom a missed opportunity for surveillance / security

• Missed chance to create a new public linear park including the River RomThe Society continues to feel that there is insufficient coordination between this proposal and other proposed development in the area and that, consequently, the development would result in a piecemeal and chaotic environment which would be to the detriment of the quality of life, health, sense of safety and economy in the town. The proposed development does not make a coherent contribution to greatly improved biodiversity and ecosystem in the town.

Officer comment: The issues raised are addressed in the context of the report.

#### 8.0 Relevant Policies

8.1 The following planning policies are material considerations for the assessment of the application:

# National Planning Policy Framework (2023)

- 8.2 The National Planning Policy Framework (NPPF) sets out Government planning policies for England and how these should be applied. It provides a framework within which locally-prepared plans for housing and other development can be produced. Themes relevant to this proposal are:
  - Chapter 2 Achieving sustainable development
  - Chapter 5 Delivering a sufficient supply of homes
  - Chapter 6 Building a strong, competitive economy
  - Chapter 8 Promoting healthy and safe communities
  - Chapter 9 Promoting sustainable transport
  - Chapter 11 Making effective use of land
  - Chapter 12 Achieving well-designed places
  - Chapter 14 Meeting the challenge of climate change, flooding and coastal change
  - Chapter 15 Conserving and enhancing the natural environment
  - Chapter 16 Conserving and enhancing the historic environment

#### London Plan 2021

- GG1 Building strong and inclusive communities
- GG2 Making the best use of land
- GG3 Creating a healthy city
- GG4 Delivering the homes Londoners need
- GG5 Growing a good economy
- GG6 Increasing efficiency and resilience
- D1 London's form, character and capacity for growth
- D2 Infrastructure requirements for sustainable densities
- D3 Optimising site capacity through the design-led approach
- D4 Delivering good design
- D5 Inclusive design
- D6 Housing quality and standards
- D7 Accessible housing
- D8 Public realm
- D11 Safety, security and resilience to emergency
- D12 Fire safety
- D14 Noise

- G4 Open space
- G5 Urban greening
- H4 Delivering affordable housing
- H5 Threshold approach to applications
- H6 Affordable housing tenure
- H10 Housing size mix
- H12 Supported and specialised accommodation
- H13 Specialist older persons housing
- S4 Play and informal recreation
- E9 Retail, markets and hot food takeaways
- E11 Skills and opportunities for all
- G1 Green infrastructure
- G9 Geodiversity
- SI1 Improving air quality
- SI2 Minimising greenhouse gas emissions
- SI3 Energy infrastructure
- SI4 Managing heat risk
- SI5 Water infrastructure
- SI6 Digital connectivity infrastructure
- SI7 Reducing waste and supporting the circular economy
- SI12 Flood risk management
- SI13 Sustainable drainage
- T1 Strategic approach to transport
- T2 Healthy Streets
- T3 Transport capacity, connectivity and safeguarding
- T4 Assessing and mitigating transport impacts
- T5 Cycling
- T6 Car parking
- T9 Funding transport infrastructure through planning
- DF1 Delivery of the Plan and Planning Obligations

#### Affordable Housing and Viability Supplementary Planning Guidance (SPG) (2017)

- 8.3 The following area key excerpts from the Mayoral guidance on the provision of affordable housing:
  - Viability Tested Route: 'Schemes which do not meet the 35 per cent affordable housing threshold, or require public subsidy to do so, will be required to submit detailed viability information (in the form set out in Part three) which will be scrutinised by the Local Planning Authority (LPA), and where relevant the Mayor, and treated transparently. Where a LPA or the Mayor determines that a greater level of affordable housing could viably be supported, a higher level of affordable housing will be required which may exceed the 35 per cent threshold. In addition, early and late viability reviews will be applied to all schemes that do not meet the threshold in order to ensure that affordable housing contributions are increased if viability improves over time'.

#### Play and Informal Recreation SPG (2012)

8.4 The calculator accompanying this SPG should be used to estimate the child yield associated with the scheme and the amount of any play space subsequently required as a part of the proposal.

# Sustainable Design and Construction (2014)

8.5 This SPG contains advice on natural resource management, climate change adaptation and pollution management. It reinforces similar policies contained within national and local planning policy.

# Character and Context SPG (2014)

8.6 This document sets out the principles of site responsive design that should inform the Design and Access Statement to be submitted with the application, helping to promote the right development in the right place.

# Housing Design Standards LPG (2023)

- 8.7 The Housing Design Standards guidance provides a set of standards and checklist of London Plan policy requirements for housing grouped under 3 broad headings which reflect the scale they operate at:
  - Placemaking and the public realm the area around the site
  - Shared spaces and ancillary spaces communal spaces within the site
  - Homes and private outside space private homes and spaces within the site.

#### Accessible London SPG

- 8.8 This and the document Design and Access Statements: How to write, read and use them (Design Council, 2006) guidance from Design Council CABE will also help to inform preparation of the Design and Access Statement needed to accompany the application.
- 8.9 Romford is described in Table A1.1 of the London Plan as a Metropolitan town centre with high growth potential for commercial and residential land uses, it is also a strategic area for regeneration.

#### Havering Local Plan (2021)

- 8.10 The following policies should inform design of the proposed development:
  - 1 Romford Strategic Development Area
  - 3 Housing supply
  - 4 Affordable Housing
  - 5 Housing mix
  - 6 Specialist Housing
  - 7 Residential design and amenity
  - 12 Healthy communities
  - 14 Eating and drinking
  - 16 Social Infrastructure
  - 17 Education
  - 18 Open space, sports and recreation
  - 19 Business Growth (protection of designated Locally Significant industrial Sites)
  - 23 Transport connections
  - 24 Parking provision and design
  - 26 Urban design
  - 27 Landscaping
  - 29 Green infrastructure

- 30 Nature conservation
- 33 Air quality
- 34 Managing pollution
- 35 On-site waste management
- 36 Low carbon design, decentralised energy and renewable energy

#### Havering Supplementary Planning Documents (SPDs)

- 8.11 Aspects of the following documents apply to the proposed development though need to be read in combination with newer mayoral guidance:
  - Residential Design (2010);
  - Sustainable Design and Construction (2009); and
  - Planning Obligation (Technical Appendices) (2013).

#### 9.0 MATERIAL PLANNING CONSIDERATIONS

- 9.1 The main planning issues raised by the application that the committee must consider are:
  - Principle of the Development
  - Standard of Design and Layout, Green Grid and Impact on Views
  - Residential Amenity
  - Housing Provision / Mix and Affordable Housing
  - Retention of Industrial Floorspace / protection of the LSIS Seedbed site.
  - Provision of Community Facilities
  - Traffic, Parking, Access, Servicing and Sustainable Transport
  - Sustainability and Energy Efficiency
  - Ecology and Biodiversity
  - Flood Risk, Drainage and Urban Green Factor
  - Environmental Issues
  - Sustainable Waste Management
  - Accessibility and Inclusivity
  - Secure by Design
  - Financial and Other Mitigation

# **Principle of Development**

- 9.2 The application is for the delivery of up to 840 new residential dwellings (Class C3) and a minimum of 3,000sqm industrial floorspace provision is supported as both the wider London and Local Plans support such proposed development given that it is a brownfield site with excellent public transport accessibility that is within close proximity to the metropolitan town centre of Romford and is located within the Romford Strategic Development Area and the London Plan Opportunity Area.
- 9.3 Policy 1 of the Local Plan provides a comprehensive overarching policy for the Romford Strategic Development Area, which this site forms part, for the delivery of over 5,300 new high quality homes in well managed residential and mixed use schemes that provide attractive places to live and which are well integrated with the existing community.
- 9.4 The National Planning Policy Framework 2023 states that housing applications should be considered in the context of the presumption in favour of sustainable development. The London Plan notes the pressing need for housing and the general requirement to improve

housing choice, affordability and quality accommodation. The London Plan (Policy D3) also states that development should optimise housing output subject to local context and character.

- 9.5 On the 30th May 2022, the Government issued Havering with an updated Housing Delivery Test result for 2021. The update takes account of the adoption of the Havering Local Plan in November 2021 and reflects the stepped housing targets set out with the Plan for the period 2016-2031. The updated Housing Delivery Test Result is 78%. In accordance with the NPPF the "Presumption" due to housing delivery therefore does not apply.
- 9.6 Based on the latest Housing Trajectory (initially published in 2019 and updated in 2023 through the Havering Authority Monitoring Report), Havering cannot currently demonstrate a five year supply of deliverable housing sites. The Havering Local Plan was found sound and adopted in 2021 in the absence of a five year land supply. The Inspector's report concluded:
  - "85. Ordinarily, the demonstration of a 5-year supply of deliverable housing land is a prerequisite of a sound plan in terms of the need to deliver a wide choice of homes. However, in the circumstances of this Plan, where the housing requirement has increased at a late stage in the examination, I ultimately conclude that the Plan, as proposed to be modified, is sound in this regard subject to an immediate review.
  - 86. This is a pragmatic approach which is consistent with the findings of the Dacorum judgement. It aims to ensure that an adopted plan is put in place in the interim period before the update is adopted and the 5-year housing land supply situation is established."
- 9.7 The Council is committed to an immediate update of the Local Plan and this is set out in the Council's Local Development Scheme. A full update to the trajectory will be prepared as part of the ongoing work on the Havering Local Plan.
- 9.8 Therefore, in the meantime whilst the position with regard to housing supply is uncertain, consideration has been given to the effect of the tilted balance referred to in Paragraph 11(d) of the NPPF as if the presumption in favour of sustainable development outlined in paragraph 11(d) of the National Planning Policy Framework (NPPF) has been engaged.
- 9.9 Para 11(d) states that where the policies which are most important for determining the proposal are out of date, permission should be granted unless (i) the application of policies in the Framework that protect areas or assets of particular importance provide a clear reason for refusing the development, or (ii) any adverse impacts of doing so would significantly and demonstrably outweigh the benefits when assessed against the policies in the Framework taken as a whole. Fundamentally this means that planning permission should be granted unless any adverse impacts of doing so would significantly and demonstrably outweigh the benefits when assessed against the policies in the NPPF taken as a whole. Thus, the proposal for up to 840 units would assist significantly in helping Havering achieve its housing target and is therefore supported.
- 9.10 The proposal also includes a minimum of 3,000sqm of flexible industrial floorspace including 16 with mezzanine areas. As the proposal is for a residential-led mixed use scheme this aspect fulfils the above policy requirement and would be acceptable in principle, furthermore given its urban location supported by a PTAL score of up to 6a, the site is considered a sustainable location. The proposal in this regard accords with the aims of Policy 20 of the Local Plan.

- 9.11 The proposal would result in the loss of retail floorspace. However, as the retail units are classified as out of town retail, there is no protection through national, London Plan or Local Plan retail policy which all promote town centre retail.
- 9.12 In light of the above policy considerations, officers are of the view that there are no in principle objections to a residential-led development coming forward on this site, the proposal seeks to increase housing supply and retains an appropriate provision of industrial floorspace in an area supported by sustainable transport patterns. The Environmental Information submitted in support of the application does not suggest that there is a specific reason why the uses proposed would not be acceptable in principle on the site. Full consideration of the specific issues raised by the development are undertaken below

# Standard of Design, Layout, and Impact on Views

- 9.13 The NPPF at paragraph 130 advocates that developments function well and add to the overall quality of the area, be visually attractive, sympathetic to local character and history, establish a strong sense of place and create places that are safe, inclusive and accessible. Paragraph 134 states that 'development that is not well designed should be refused, especially where it fails to reflect local design policies and government guidance on design, taking into account any local design standards or style guides in plans or supplementary planning documents'. This is reinforced in London Plan Policy GG1, which seeks the involvement of local communities and stakeholders in the planning of large developments.
- 9.14 Policy D3 of the London Plan encourage the optimisation of sites through a design-led approach, having regard to local context, design principles, public transport accessibility, and capacity of existing and future transport services. The higher the density of a development, the greater the level of design scrutiny that is required, particularly qualitative aspects of the development design, as described in Policy D4 of the London Plan. This is echoed in Policy 26 of the Local Plan.
- 9.15 Policies D3 and D4 of the London Plan require that buildings, streets and open spaces should provide a high quality design response that has regard to the pattern and grain of the existing spaces and streets in orientation, scale, proportion, appearance, shape and form. This is echoed in Policy 26 of the Local Plan.
- 9.16 Policy D9 of the London Plan places great emphasis on the intention that tall buildings should be plan-led at the local level. It defines what is considered a tall building for specific localities, the height of which will vary between and within different parts of London but should not be less than 6 storeys or 18 metres measured from ground to the floor level of the uppermost storey. The policy is clear that "Tall buildings shall only be developed in locations that are identified as suitable in Development Plans". Policy 1 of the Havering Local Plan identifies a tall building is generally anything which is of significantly greater height than its context and that tall buildings may be acceptable in the vicinity of the station subject to high quality design and strong public realm propositions at ground level.
- 9.17 Supporting text to Policy D9 of the London Plan states that whilst high density, does not need to imply high rise, tall buildings can form part of a plan-led approach to facilitating regeneration opportunities and managing future growth, contributing to new homes and economic growth, particularly in order to make optimal use of the capacity of sites which are well-connected by public transport and have good access to services and amenities. Tall buildings can help people navigate through the city by providing reference points and emphasising the hierarchy of a place such as main centres of activity, and important street

junctions and transport interchanges. Tall buildings that are of exemplary architectural quality, in the right place, can make a positive contribution to London's cityscape, and many tall buildings have become a valued part of London's identity..

# The Design Response

9.18 The outline application is submitted with all matters reserved for future determination; the detailed design, layout and elevational form of buildings is not before the Council. The application is however accompanied by a Design Code that seeks to explain the approach to design and layout:

**Parameter Plans** – These set design parameters in terms of site layout, maximum building heights and provision of open space.

**Design Code** – Sets out detailed design guidance for future phases on matters such as massing and scale, frontage, access, orientation, amenity, architectural character and materials.

**Indicative Plans –** Provide an indication of how the development could come forward. **Design and Access Statement** – Provides a narrative as to the vision, objectives, design principles and key design elements of the scheme, including masterplanning and site layout, open space, character areas and landscaping.

#### Overview

- 9.19 The proposal has undergone extensive Pre-App and Post-Submission discussion with Officers. The relatively high density of the proposal represented a significant change in the character of the area, and therefore led to a strong focus on heights and massing during these discussions. Negotiations have led to a fairly substantial reduction in density (since early stage of Pre-App meetings), although there are still a number of 12 storey buildings that form a visual mass of taller buildings away from the town centre. To address concerns the scheme took a design-led approach to establish an appropriate layout and massing, prioritising the delivery of new public realm and communal space and enhancing connectivity between the town centre and along the River Rom. The resulting scheme comprises six mixed use blocks arranged around a central spine road and park / open space areas that will provide a space for the local community that is sheltered from the activity in the surrounding road network.
- 9.20 The masterplan is organised around the central spine road, helping to improve pedestrian and cycle links in the wider area. The proposed layout helps to create well defined frontages to streets, and allow for more private spaces to residential podium access and balconies.

# Appraisal of design approach

9.21 The site sits within the Romford Strategic Development Area of the Local Plan, Policy 1. This site has the potential to form a key node in any future pedestrian movement from the station south towards the Former Ice Rink site, Queen's Hospital, the adjacent Homebase site, South Street and along the River Rom. Its importance therefore necessitates an indepth understanding and awareness of how the site sits in the wider context to ensure it can deliver a high quality proposal that contributes positively to Romford in the immediate and longer term. This should include as a minimum an analysis of the wider site connections that demonstrate the development in its current and potential future urban context. The site has been identified as appropriate for intensification and densification, addressing the housing shortfall in the borough, and delivering much needed additional capacity and amenity.

- 9.22 The proposal would be contrary to Policy D9 of the London Plan as the site is not currently designated as an area allocated for tall buildings. However, within the context of the site's location within close proximity to the Romford Town Centre and being in the Romford Strategic Development Area and London Plan Opportunity Area, it is considered that there are reasonable grounds and justification for the proposal to depart from Policy D9 of the London Plan. This should also be seen in the light that the GLA have not objected to the proposal with regard to the tall buildings policy.
- 9.23 In terms of the height Officers raised concerns that further reductions in height to the 3 proposed blocks of 12 storeys sought further reductions to help the scheme to better integrate into the emerging context. However the applicant did not agree and also stated they were unable to accommodate this due to viability issues. In order to help mitigate any negative impacts relating to height, the taller buildings are proposed in least constrained areas of the site, towards the north in closer proximity to Romford town centre, and to the west of the site to Rom Valley Way. Two of the 12 storey blocks step down in height towards the Rom Valley Way which helps to reduce the impact on the street, while lower scale blocks of 2-4 storeys located in between the taller blocks help to break down the overall massing. Given the overall quality of the proposal as set out in the parameters and design code and location on a busy town centre road where change in character is taking place, it is considered that it may be difficult to demonstrate sufficient harm to refuse on the grounds of height of the buildings, although it is recognised that this is a matter that Members could come to a contrary view. There are matters which could outweigh any potential harm relating to the height and massing of the proposal such as substantial public realm upgrades, provision of community and commercial uses alongside housing, and allowance for a future school.

#### Quality of public realm

- 9.24 The landscape strategy creates a central square and a series of residential courtyards. It maximises opportunities for planting to help achieve a relatively high Urban Greening Factor score of 0.4.
- 9.25 Additional space given to Rom Valley Way creates the opportunity for pedestrian/cycle improvements and tree planting. This would improve the quality of the street, creating more favourable conditions for people without impacting traffic. It would help accommodate the uplift in the number of people living and working in the area.
- 9.26 The submission includes an Environmental Statement that outlines the development would not have an adverse impact on overshadowing and micro-climate, Achieving sufficient sunlight to public spaces is a challenge due to density of the proposal, but overall the height and massing have been reduced to an acceptable level to achieve adequate sunlight to the majority of the site.
- 9.27 Ground floor land uses such as retail units, and restaurants will help activate the public realm.

# Scale, Massing and Design, quality of 'tall building' and Context Issues

9.28 The proposal aims to achieve a step down in scale from more central sites such as Waterloo Road and Bridge Close. Where taller blocks of 10 and 12 storeys are shown, extensive discussions have taken place to limit the width/bulk to achieve a more elegant silhouette and better integrate with the surroundings. Elsewhere a maximum of 8 storeys to site boundary is generally shown, stepping down to 6 and 3 at more sensitive locations.

Some blocks of 10 storeys are shown where impacts on views and neighbouring sites are minimised.

9.29 The use of green landscaping at ground floor and podium level will help soften the appearance of the blocks massing. Building separation when considered with the height and massing provides variation in street hierarchy.

#### Quality of residential accommodation

- 9.30 The proportion of dual aspect units has been increased with a target to achieve a minimum of 65% dual aspect units across the scheme, and single aspect North West facing units minimised. This helps to achieve adequate daylight and natural ventilation to the majority of dwellings.
- 9.31 Adherence to key London Plan and LB Havering policies means that minimum space standards have been achieved and all dwellings have private amenity space. The objectives of adaptability and diversity are well addressed by the scheme. The proposed restaurant and retail units are adaptable with flexible ground floor design options.

#### Architectural expression

- 9.32 Elevations have been refined through the planning process to improve coherence and quality of detailing.
- 9.33 The site is of a size and location where it can define its own character. The proposed material choices and finishes shown are considered to provide a high quality appearance contributing to the legibility and appearance of the site. The Design Code has treated the perimeter of the blocks with three settings, an urban, local street and parkland. There are subtle differences between the three typologies which all would contribute towards the different settings across the site and positively contribute to the public realm. The western side facing Rom Valley Way and through part of the interior is within an urban setting where the emphasis is with minimal defensible space providing privacy for individual dwellings and public realm coming up close to the building line. Towards the south within the interior are facing local street typologies with identifiable and varied front doors and side walls demarcating front amenity space. The parkland responds with a more inclusive soft planting to the front of the building edge which faces the River Rom, forest park and intervening open space between plots B and C.
- 9.34 Overall, in terms of detailed architectural design, it is considered that the proposals have been carefully considered and subject to the conditions outlined above, the proposal achieves a design which would be difficult to demonstrate sufficient harm to refuse on the grounds of height of the buildings, however there are elements which serve to enhance the character of the buildings and the surrounding area. Information provided within the design code regarding issues such as the quality of ground floor frontage, the role of set back upper floors, and the angling of frontages helps to secure the quality of the scheme and provide guidance for future reserved matters stages.
- 9.35 Finally, a robust palette of materials is shown, based on a study of the existing materials in and around Romford. These will be confirmed at future reserved matters stages which will ensure an appropriate standard of design across the whole site is maintained.
- 9.36 Other than future confirmation of materials as outlined above, it is considered that a high quality development can be achieved and as such, the height and massing of the scheme would be acceptable.

# **Residential Amenity**

- 9.37 London Plan Policy D6 Housing quality and standards states that buildings and structures should not cause unacceptable harm to the amenity of surrounding land and buildings in relation to privacy, overshadowing, wind and microclimate, adequate passive ventilation; that housing development should maximise the provision of dual aspect dwellings and normally avoid the provision of single aspect dwellings. A single aspect dwelling should only be provided where it is considered a more appropriate design solution to optimise the development of a site through a design-led approach. It also provides the minimum quantitative standards for private internal space, private outdoor space and floor to ceiling heights for all tenures of residential housing.
- 9.38 Policy 7 of the Local Plan requires all development to achieve a high standard of privacy and amenity, and sets out a number of criteria for the consideration of the same. In addition, development should be designed, orientated and positioned in such a way to minimise overlooking between dwellings.
- 9.39 These requirements are also further elaborated within the Mayor's London Housing Design Standards 2023. These set out a benchmark unit per core per floor ratios. Together these form the pivotal backbone for the quality of any future residential accommodation. The SPD details specific space standards for communal areas, storage, bathroom spaces and corridor widths.
- 9.40 The Building Research Establishment (BRE) guidelines provides a methodology for assessing the vertical sky component and sunlight assessment within habitable rooms to understand the amount of daylight afforded to these spaces. The Vertical Sky Component (VSC) of a window is a measure of the amount of sky that is visible from the vertical centre of the window. To provide a good level of natural daylight the VSC of the main window to a room needs to be no less than 27% and no less than 0.80 times its former value. If the VSC is less than the required 27% then a further comparison of the existing and proposed VSC levels is required.

#### Future occupiers

- 9.41 In respect of VSC on the basis of the facades of the indicative masterplan the scheme as the actual positioning of the windows at this stage is unknown, shows that the vast majority of the facades would receive a VSC of above 27% in line with the BRE Standards. The other facades are likely to achieve figures below 27% but within acceptable limits for such a development. This is something, which would be assessed at reserved matters stage as each phase comes forward.
- 9.42 For sunlight exposure it has been modelled that 86% of all facades would be in excess of 90 minutes of sunlight exceeding the BRE recommendation. A further 5% of the facades would see more than 60 minutes of sunlight at the equinox and 4% would have more than 30 minutes of sunlight. This is considered to be an acceptable yardstick for receiving good level of sunlight and provide a good base for future reserved matters applications.
- 9.43 Overall, given the density, design and layout of the perimeter and open courtyard blocks proposed, it is considered that the number of dual aspect units has been maximised and the number of north facing single aspects units minimised, which have also been provided with relatively shallow floorplans and staggered/projecting elevations, and as such on balance the quality of the residential units is considered to be acceptable.

9.44 The submitted daylight and sunlight assessment concludes that the new residential units and the areas of public realm will receive good levels of light and comply with BRE guidelines. With regard to overshadowing, it is considered that, for the majority of amenity areas, the scheme has been designed to achieve appropriate conditions.

# Surrounding buildings / land uses to the site

9.45 It is noted that there would not be a significant impact from the proposed development to the land to the north and south of the application site. Officers are of the view that the impact on neighbouring properties will be acceptable.

South Street including St David's Court, Beech Court Care Centre and 1-31 The Maltings

9.43 Taking into account the maximum parameters, the height of the blocks proposed and the separation distances to these properties it is not considered that the proposals would result in a significant adverse impact on these residents amenity.

# 32-43 The Maltings

- 9.44 Following further discussion with the applicant a Daylight/Sunlight Note was submitted (DLSL) which considered floorplans provided by the council to ensure the assessment correctly took into account the rooms which are served by the west facing windows that would be most affected by the proposed development.
- 9.45 The four storey west elevation within 32-43 The Maltings have five windows on each floor that would face the application site. The middle window on each floor is not a habitable room but serves circulation space within the apartment block. The two windows either side of the middle window on each floor serve two separate apartments and lead to bedrooms, kitchen and lounge windows. It is understood that the internal configuration is the same on each floor.
- 9.46 Notwithstanding the comparison with other units in The Maltings development it is noted that the west facing elevation would be impacted beyond the BRE recommendations. The VSC at ground floor would range between 22.1-24.5% which is below the BRE 27% recommendation and is more than 0.80 times it former value, although it does incrementally improve in the apartments above.
- 9.47 The shortfall in internal light for the apartments in The Maltings is a significant shortfall, and the effect on light to these rooms would have to be carefully considered for the application.
- 9.48 The applicant has commented that the VSC range of the affected windows are similar to compliant BRE windows and that the proposed maximum parameter massing are a worse case scenario which as a result of the reserved matters may mean that the VSC results are likely to improve further.
- 9.49 It is recognised there would be a noticeable reduction in the internal light for these habitable rooms below the BRE recommended levels, however, this needs to be weighed against the significant wider benefit the development would bring to the area. Therefore, whilst there would be a noticeable reduction in light to these habitable windows for these residents, on balance the reduction in light, whilst noticeable, is not so significantly below the BRE standards to warrant refusal on these grounds given the overall wider benefits of the development as a whole.

#### Conclusion

9.50 Given the above with regard to the outline application, a condition is recommended restricting the maximum number of dwellings to 840. The maximum number achievable may be less subject to detailed consideration of the reserved matters and requirement to achieve an acceptable mix of unit sizes and types, good standards of residential quality for future occupiers and acceptable amenity impacts to neighbouring properties. In conclusion, it is considered that the imposition of this condition would be an acceptable way to ensure future quality in the outline phases is secured.

# Children's Play Space

- 9.51 London Plan Policy S4 requires development proposals that include housing to make provision for play and informal recreation, based on the expected child population of the scheme and an assessment of future needs and this is re-enforced by Policy 18 of the Havering Local Plan. Where it is not possible to include such facilities within the development site, the Council will require the facilities to be provided nearby or an off-site financial contribution. The Mayor's SPG 'Providing for Children and Young People's Play and Informal Recreation' contains more detailed guidance, including a benchmark of 10sqm of usable play space per child. The Council's Open Space, Sport and Recreation Study also identifies a need for 1 play area catering for under-11s and 1 for children between 12-16, to meet an existing shortfall in the local area.
- 9.52 The supporting DAS, Landscape Strategy DAS and Planning Statement set out the type of play areas, the zone/area in which they would be located and the size of each play area and total areas for each type. These are set by the Parameter Plans and Design Codes to be provided within each of the development phases. The child yield for the proposal is approximately 249. The total play area provision would therefore amount to 2,486sqm to be policy compliant on the basis of the 10% affordable housing offer.
- 9.53 The applicant proposes to provide 3161 sqm which would satisfy policy requirements and demonstrate an uplift of overall space within the site. The Design Code allocates the open spaces within the site to ensure that the requirement for all age groups have been met.
- 9.54 The Section 106 is considered the appropriate mechanism to secure the management of these spaces in perpetuity. It is therefore considered the proposal provides sufficient on site open space provision to satisfy London Plan Policy S4 and Local Plan Policy 18.

#### **Housing Provision / Mix and Affordable Housing**

- 9.55 Policy H4 of the London Plan seek to maximise the delivery of affordable housing, with the Mayor setting a strategic target of 50%. Local Plan Policy 4 seeks at least 35% affordable housing based on habitable rooms and tenure split of 70:30 in favour of social rent. Policy H6 of the London Plan has at least 30% Social Rent (social rent or affordable rent), at least 30% intermediate (London Living Rent or shared ownership) and the remaining 40% as determined by the Local Planning Authority.
- 9.56 The application was accompanied by a Financial Viability Appraisal (FVA). The viability scenarios have been reviewed by the Council's appointed viability consultants who have concluded that the amount on offer is the most that can viably be achieved at the present time.
- 9.57 Following the above review, the applicant submitted an addendum in response and concluded that that the scheme cannot viably provide any affordable housing based on

present day industry standard assumptions. Notwithstanding this, the applicant has confirmed they are committed to delivery of the scheme with Affordable Housing in addition to CIL contributions and other financial contributions to make the proposal acceptable in planning terms.

- 9.58 The level of affordable housing proposed is somewhat short of policy aspirations, nevertheless it is considered that the Council has insufficient grounds to come to an alternative conclusion on viability. Officers worked through with the applicant a number of different scenarios with differing proportions of affordable housing provision, larger overall percentages of affordable housing were offered and whilst these would provide a greater overall figure of affordable units, these would have had a lower provision of social rented units those which are specifically identified by the Council to meet the housing demand. As such officers are satisfied that whilst the affordable housing offer would only be 11% of the overall units, the tenure mix of units and the actually units sizes themselves have been maximised to meet the Council's identified need for 2 bed 4 person and 3 bed 6 person units.
- 9.59 Given the size and timescales of the development in delivering up to 840 residential units over 6/7 phases, an early, mid and late stage review mechanism will be required to be secured via the legal agreement in line with the London Mayor's Affordable Housing and Viability SPG. Additionally, the phasing of the affordable housing delivery by tenure will also be secured via the s106 legal agreement.
- 9.60 It is therefore considered that the range and mix of housing proposed would address the objectives in terms of housing delivery, as well as promoting mixed and balanced communities in accordance with NPPF, London Plan and Local Plan requirements. The proposed delivery of 11% affordable housing, with a significant proportion of large family dwellings, is accepted to be the maximum that can be achieved having regard to current development viability and the requirements for the delivery of other infrastructure from the development value created on the site. A review mechanism is nevertheless proposed to ensure that opportunities to increase the provision of affordable housing to meet planning policy aspirations can be realised, where-ever possible. Proposals accord with the aims of Policy 4 of the local plan.

#### **Unit Mix**

- 9.61 The NPPF (2023) seeks to steer development to deliver a wider choice of high quality homes, widen opportunities for home ownership and create sustainable, inclusive and mixed communities. Policy H10 of the London Plan encourages new developments offer in a range of housing mix choices. The above policy stance is to allow Londoners a genuine choice of homes that they can afford and which meet their requirements for different sizes and types of dwellings in the highest quality environments.
- 9.62 Policy 5 of Havering Local Plan states that 'the Council will support development proposals that provide a mix of dwelling types, sizes and tenures. All housing schemes should include a proportion of family sized homes and reflect the recommended housing mix identified in in the table below; that where proposals are seeking to provide retirement, sheltered or extra care housing, the Council recognises that there may be a need for greater flexibility with regard the mix of units to be provided within developments and the housing mix as set out in table below does not apply to such proposals:
- 9.63 The development would largely provide one-bed and two-bed units, however, there is a proportion of three and four bed units as set out in the table below:

	1Bed 1P	1 Bed 2P	2 Bed 3P	2 Bed4P	3 Bed 4P	3 Bed 5P	3 Bed 6P	4 Bed 6P
Private	20-50%		30-60%		10-20%		0-5%	
Low-Cost Rent	0%	10%	0%	40%	0%	0%	40%	10%
Intermediate	4	0%	50	0%		10%		0%

9.64 However, the Council's Housing Team has been engaged in establishing and agreeing the preferred unit mix in order to maximise the level of family units from the site, in line with prevailing policies. This is important, as this site is within the Romford Strategic Development Area and has the potential to deliver a significant proportion of housing, particularly affordable housing, which is has been discussed in more detail above. On this basis, there is no objection to the tenure mix as currently proposed.

# Conclusion

9.65 For the reasons outlined above and subject to the relevant legal obligation set out earlier in this report, it is considered that the development accords with key policy objectives in relation to housing and affordable housing provision.

# Retention of Industrial Floorspace / protection of the LSIS Seedbed site.

- 9.66 London Plan Policy E4 advocates that sufficient supply of land and premises should be available to meet current and future demands for industrial uses and related functions. An emphasis is placed on locations that are well connected by public transport, walking and cycling which contribute to other planning priorities including housing, schools and other infrastructure. The Seedbed Centre is allocated as a locally significant industrial site (LSIS) which is identified by London Plan Policy E6 and Local Plan Policy 20. In considering proposals for the loss of LSISs and non-designated industrial land, the Council will take into account the wider land-use objectives of the Local Plan because the release of land which is no longer needed for employment use may assist in securing these.
- 9.67 The current Seedbed Centre provides 3,263 square metres of floorspace where 1,788 is in industrial use. The proposal is for the demolition of buildings within the LSIS, however, whilst the scheme is residential led it includes the provision of a minimum of 3000 square metres of light and general industrial uses.
- 9.68 The proposed development would be undertaken over a phased period which would allow existing tenants to be re-housed within the new development without needing to find interim accommodation. Over the duration of the application the D&A and Design Code has been amended to ensure that 3000 square metres is available at all times to provide the floorspace for relocation. The units can be configured to create smaller units or amalgamated to create larger units depending on the different business requirements. Further amendments have been made to ensure the ceiling height of the industrial units allows for the inclusion of mezzanines to provide greater flexibility for existing and new industrial uses to utilise. The industrial uses are anticipated to be located in plots A1, A2 and D2 which are adjacent to Rom Valley Way and would be serviced to the rear by undercroft parking and manoeuvring space. The maker's yard area between blocks A1 and A2 provides further external space for

- deliveries and servicing for the industrial units. The proposed vehicular route creates a loop to and from Rom Valley Way adjacent to the industrial uses and their parking/servicing areas.
- 9.69 It is considered the combination of the commitment by the applicant and the proposed phasing of the scheme in principle would provide a satisfactory mechanism for industrial units being available to existing businesses for relocation during the course of the development.
- 9.70 To ensure that the floorspace is available during the construction stage over the phased time period it is considered expedient in attaching a planning condition to secure that no less than 3000 square metres would be available at all times. Furthermore, the submission of a detailed method statement which can be secured by planning condition would allow the applicant to explain how the process of rehousing of existing businesses would be implemented. The development would therefore be made acceptable against London Plan Policy E4 and Local Plan Policy 20 by ensuring that sufficient industrial space is maintained throughout the period of construction and post construction.

# Traffic, Parking, Access, Servicing and Sustainable Transport

- 9.71 London Plan policy T4 states that 'when required in accordance with national or local guidance, transport assessments/statements should be submitted with development proposals to ensure that impacts on the capacity of the transport network (including impacts on pedestrians and the cycle network), at the local, network-wide and strategic level, are fully assessed. Transport assessments should focus on embedding the Healthy Streets Approach within, and in the vicinity of, new development. Travel Plans, Parking Design and Management Plans, Construction Logistics Plans and Delivery and Servicing Plans will be required having regard to Transport for London guidance'. Policies T2 and T5 relate to healthy streets, the provision of cycle and pedestrian friendly environments, whilst policy T6 relates to parking standards. Local Plan policies 23 and 24 seek support development which ensures safe and efficient use of the highway and demonstrates that adverse impacts on the transport network are avoided or, where necessary, mitigated and reinforce the aims of London Plan policy T4, which aims to contribute to modal shift through the application of parking standards and implementation of a Travel Plan..
- 9.72 The application is accompanied by a Transport Assessment. The Council and TfL have also undertaken traffic modelling as part of a wider exploration of traffic generation and its potential mitigation, associated with the development. The TA has been fully considered by the Highway Officer who has not raised any objections to the proposal.
- 9.73 Whilst the proposal would result in a significant number of residential units at this site, having carried out an assessment, broadly speaking, the residential use of this site would be likely to result in reduced journeys to and from this site, particularly at peak hours, compared to the current use of the site.
- 9.74 The accompanying Transport Assessment (TA) concludes that the Development is unlikely to have any material impact on the level of personal injury accidents in the area. As detailed in the accompanying TA, electric car charging points will also be provided in accordance / above policy requirements. This will be secured by an appropriate condition.
- 9.75 Vehicular access to the Site, including for refuse and delivery, is provided via Rom Valley Way and Davidson Way linking to the internal spine access road.
- 9.76 The overall car parking ratio is 0.03 car parking spaces per residential unit (840). The applicant has confirmed that a minimum of 3% would allow for disabled residential parking. The scheme comprises 44 car spaces (accessible spaces), comprising 26 residential, 17

- industrial and 1 car club space. The PTAL of the site ranges between 4 and 6a and is considered to be excellent.
- 9.77 The scheme will provide approximately 1,550 cycle spaces across the site, including 22 for visitors to be located on Sheffield stands. TfL has advised that the proposed cycle parking quantum exceeds the minimum London Plan quantum requirements. Taking into account the cycling parking section in the Design Code it is considered that a planning condition for details of how the parking areas are designed can ensure that the LCDS standards in qualitative terms are incorporated into the scheme to satisfy London Plan Policy T5.
- 9.78 Management, charging and hire arrangements are also needed. The submitted drawings should indicate the location of the relevant area, even if details are to be confirmed subsequently. Notwithstanding, officers are of the view that adequate cycle parking will be provided for the development in line with relevant policies and their provision secured by conditions. No explicit provision is dictated for motorcycles or scooters but the proposed parking strategy requirements are expected to make such provision and are required by condition.

### Internal Roadways/Pedestrian/Cycling/Green Link Provisions

- 9.79 The Parameter Plans highlight a central spine road layout of the site consisting of primary routes which serve to connect the internal road network to all points of access/egress such as Davidson Road and Rom Valley Way. These primary routes are supported by a secondary route network which acts as an arterial link from the primary routes to the minor access road layouts hence serving to create suitable connectivity to the various areas of destination within the site.
- 9.80 Detailed designs for the road layouts and how they interact with the Green Link provisions (a part of the Council's Liveable Neighbourhoods improvement to cover Rom Valley Way), servicing/delivery/emergency service and school drop off aspects, together with pedestrian and cycle facilities thorough the site will be subject to future reserved matter applications as they come forward as part of the phased regime of the project.
- 9.81 It will be expected that the roadway will be substantively traffic calmed in a fashion to achieve the desired aim of affording sustainable travel modes such as walking and cycling a clear priority over the motor vehicle. The two existing vehicle accesses are retained into the site, however the section between the 'Makers Yard' and Davidson Way access will be controlled to reduce the number of vehicle movements outside the school. Fewer vehicles will make a more suitable environment for school patrons and TfL supports that the site has been designed to minimise the potential conflict between pedestrians, cyclists and vehicles by providing multiple internal, segregated walking routes. As such, there is no potential for the internal road for rat-running given the no through nature of this area. There should however, be 'non-friendly to the private car' treatments in terms of road design/pedestrian linkages in accordance with Government best practice and guidance relevant at the time will also be required as part of any future reserved matters submission.

#### **Public Transport**

9.82 The wider area is also served by numerous bus routes currently serve the site at stops on the A1251 Oldchurch Road by the adjacent Homebase site to the north, and a further two routes stop at the Queens Hospital on the opposite side of Rom Valley Way. The nearest railway station is Romford, which is well within reasonable walking distance (960m) of all of the site. It is served by the Elizabeth Line, London Overground and Greater Anglia routes.

Consequently, the Public Transport Access Level (PTAL) is excellent, at 6a level (the far south part of the site is 4), on a scale from 0 to 6b.

- 9.83 It is accepted that the application site as it stands generates few demands on these local services. The redevelopment with its multi-faceted use types are predicted to significantly increase demand as would be expected given the significant population of the site coupled with the promotion of sustainable travel modes in lieu of the private motor vehicle. The inherent 'designed in' pedestrian permeability throughout the site would further promote this improvement in accessibility to bus services and hence increase demand.
- 9.84 The Local Highway Authority has raised no objections and as such, it is considered that the proposal would be acceptable in highway terms and it is not considered that the proposed development would result in parking or highway safety issues.

#### Conclusion

- 9.85 Overall, the transport assessment, wider area traffic modelling undertaken and the site specific and transport design outcomes associated with the development comprise a significant, long term investment in transport infrastructure, both on and off site. The impacts of the development have been modelled and found to be acceptable, subject to specific mitigation measures and associated mode shift incentives. In implementing the package of works required to manage the impacts of the development on the surrounding network, including pedestrians and cyclists; and surrounding residents, the Council will expect to engage in both further design and consultation with the new and existing community of interests.
- 9.86 Officers nevertheless consider that the proposals contained within the application, subject to appropriate controls, can be accommodated on the site and having regard to the findings of the transport assessment and environmental statement need not give rise to significant adverse environmental effects that would warrant rejection of the proposals outright.
- 9.87 It is therefore considered that the proposals satisfy relevant national, London and Local Plan policies. The acceptability of final design layouts will be subject to future detailed reserved matters submissions for each phase to ensure conformity with the outline application and Local Plan.

#### Sustainability and Energy Efficiency

- 9.88 Paragraphs 155 158 of the NPPF relate to decentralised energy, renewable and low carbon energy. Chapter 9 of the London Plan contains a set of policies that require developments to make the fullest contribution to the mitigation of, and adaptation to, climate change, and to minimise carbon dioxide emissions, where the residential element of the application achieves at least a 35 per cent reduction in regulated carbon dioxide emissions beyond Part L Building Residential development should achieve 10 per cent, and non-residential development should achieve 15 per cent through energy efficiency measures. Specifically, Policy SI2 sets out an energy hierarchy for assessing applications, as set out below:
  - 1) Be lean: use less energy
  - 2) Be clean: supply energy efficiently3) Be green: use renewable energy
- 9.89 The applicant has submitted an Energy Statement, which details the likely energy demands of the proposed development and proposed energy supply measures. A Sustainability Statement has also been submitted, which appraises policy and reviews project specific

- targets in relation to matters such as energy, water, resource conservation, waste management, biodiversity and pollution control.
- 9.90 The energy report sets out that a 48% reductions in regulated CO2 emissions, predicted to be achieved onsite across domestic and no-domestic uses.
- 9.91 The Energy Strategy sets out the following approaches to be taken to achieve the London Plan CO<sub>2</sub> target reduction:

"Be Lean" – The applicant is committed to reducing energy demand and CO<sub>2</sub> emissions related to the development.

- All dwellings will incorporate enhanced insulation in the building envelope (walls, roofs, floors and glazing) to achieve U-values
- Mechanical ventilation with high efficiency heat recovery
- Natural ventilation and openable windows where possible
- Thermal Bridging
- No cooling proposed to the residential scheme.
- Space Heating and Hot Water All blocks will connect to the proposed Rom Valley heat network
- Assumed that the non-domestic uses may install cooling as part of the tenant fit-out.
- Low energy lighting with occupancy sensing and daylight dimming controls.
- Limiting the Risk of Summer Overheating use of solar control glazing (low g-value) to reduce uncomfortable solar heat gains across all blocks.

"Be Clean" – typically be associated with Combined Heat and Power (CHP). The following measures are proposed to that effect:

- Previously an energy centre was proposed to be located within the Development to kickstart a new District Heating Network for Romford. As the development is aiming to be net zero carbon this has been discontinued.
- Each building will be provided with a central plant area for building wide communal heating plant to supply heat to all uses within each building.
- Proposed strategy is Air Source Heat Pump (ASHP) led and therefore falls under the 'Be Green' step.

Be Green" – An appraisal of available renewable energy solutions has been carried out, which has identified the following technologies as the most appropriate for the Development.

- ASHPs
- Solar PV Panels The site will provide significant installations of PV panels to the most appropriate areas. These total as a solar PV array of 490 square metres.
- 9.92 Whilst a detailed design will be necessary to demonstrate that the proposed development will achieve the overall CO<sub>2</sub> reduction, it is anticipated that through the above measures the proposal will achieve an overall CO<sub>2</sub> reduction of 48% with 19% comprising the reduction through lean measures alone. In terms of carbon offset, it is estimated that 12,867 tonnes of residential CO<sub>2</sub> and 1,743 tonnes of non-domestic CO<sub>2</sub> would need to be offset. This is estimated at £1,388,011 and the mechanism to secure this would be through the section 106 agreement.

#### **Ecology and Biodiversity**

9.84 Havering Local Plan Policy 30 states that the Council will protect and enhance the Borough's natural environment and seek to increase the quantity and quality of biodiversity by ensuring developers demonstrate that the impact of proposals on protected sites and species have been fully assessed when development has the potential to impact on such sites or species.

It is important that proposed enhancements for the site are maximised in terms of their benefit for biodiversity, and consideration should be given to wildlife friendly landscaping including green roofs and green walls to help enhance the ecological biodiversity of the site. Consideration should also be given to the incorporation of bat boxes and species specific bird boxes on or built into the fabric of new buildings.

- 9.85 The application is accompanied by an Environmental Statement (ES), which includes consideration of the ecological and biodiversity interests on the site. The Environmental Statement and Preliminary Ecological Appraisal in correlation with the submitted Biodiversity Net Gain Technical Note has been considered and there is sufficient ecological information available for determination of this application. This provides certainty of the likely impacts on designated sites, protected and Priority species & habitats and, with appropriate mitigation measures secured, the development can be made acceptable.
- 9.86 It is considered the proposal during the demolition/construction stage does not affect any statutory or non-statutory site designations in respect of geological, ecological, or landscapes sites or have significant impacts on the protection of soils. During operational there will an increase in recreational pressure which may adversely impact designated sites, however, this is considered to the low due to the provision of amenity space within the wider masterplan site.
- 9.87 In respect of local habitats within the site and wider masterplan area there is amenity grassland, buildings/hard standings, planted shrubs, broadleaved trees and scattered scrub. Heavily influencing the site is the River Rom which forms the eastern and southern boundary to the masterplan area.
- 9.88 It is considered expedient to secure the mitigation measures identified in the Environmental Statement and associated appendices by condition and that they implemented in full. This is necessary to conserve and enhance protected and Priority species particularly bats and nesting birds, and the River Rom and riparian corridor.
- 9.89 The site is generally of low importance for biodiversity, however, the River Rom contains several areas of scattered scrub along the bank. The River Rom itself is in a poor condition as is it heavily modified with reinforced concrete channel and banks, with no in-channel or bankside vegetation and is polluted. The vegetation adjacent to it consists of scattered native and non-native scrub and scattered trees.
- 9.90 Local Plan Policy 31 advocates that the Council will seek to enhance the river environment by requiring major developments in close proximity to a river to investigate and, where feasible, secure opportunities to restore and enhance rivers and their corridors in line with the Thames River Basin Management Plan (RBMP).
- 9.91 Following discussions between the Environment Agency and the applicant a Technical Note has been submitted to accompany the masterplan application which provides a summary of the options and sets out the potential for enhancement. The significant enhancement measures included as part of the Proposed Development will comprise removal of the existing vertical concrete river wall and provision of a sloped and terraced bank. It is important that the top of the banks are maintained for flood protection and to tie into the surrounding urban areas. Where proposed slopes and terraces do not fully reach the river bed, hanging planting which trails into the river channel will be used to enhance the green link. An additional planted terrace will also be included within the high flow channel. Coir rolls will be located within the low flow channel, to promote agglomeration of aquatic plants and improve biodiversity. Setting back the existing vertical concrete wall provides significant

- betterment, alongside the proposed aquatic and terrestrial planting which in turn provides the biodiversity potential of the site and the potential in creating new wildlife habitats.
- 9.92 It is acknowledged that the development cumulatively aims to retain and enhance the ecological network and it is recognised that the applicant has explored the naturalization of the River Rom which borders the masterplan site.
- 9.93 Taking a proportional approach it is considered conditions would be recommended in relation to habitat creation and enhancement within the site as well as in relation to the mitigation of possible impacts from construction activity, as recommended by the ES. This would ensure the development is acceptable and would accord with national and local planning policies.
- 9.94 Biodiversity enhancements, including for the River Rom, have been recommended to secure net gains for biodiversity, as outlined under Paragraph 174d of the National Planning Policy Framework (2023). The Biodiversity Net Gain Technical Note indicated that the proposal as submitted resulted in a gain of 6.13 habitat units (60.71% increase), a gain of 0.31 in hedgerow units (73.79% increase) and deliver 2.7 River Units offsite. The scheme has changed since these calculations were undertaken.
- 9.95 It is recognised that the Metric will need to be re-submitted at Reserved Matters once more detailed proposals are available for the site and for the River Rom.

## Conclusion

9.96 The mitigation measures identified in the Environmental Statement Chapter 11 and associated appendices are considered acceptable and as such would be expedient to secure by planning condition to conserve and enhance protected and Priority species particularly bats and nesting birds, and the River Rom and riparian corridor. This would ensure the development is acceptable against the LPA's statutory duties, London Plan and Local Plan policies.

## Flood Risk, Drainage and Urban Green Factor

- 9.97 Guidance under the NPPF seeks to safely manage residual risk including by emergency planning and give priority to the use of sustainable drainage systems. London Plan Policy SI12 states that Development proposals should ensure that flood risk is minimised and mitigated while Policy SI13 outlines that Development proposals should aim to achieve greenfield run-off rates and ensure that surface water run-off is managed as close to its source as possible. Local Plan Policy 32 will support development that seeks to avoid flood risk to people and property and manages residual risk by applying the Sequential Test and, if necessary, the Exception Test as set out in the NPPF.
- 9.98 The application site is in the most part located within Flood Zone 1 in an area benefitting from flood defences and generally has a low and very low risk of surface water flooding. The proposed surface water strategy for the site has been developed to utilise sustainable drainage techniques (SUDs) to attenuate surface water at source and reduce the risk of downstream flooding as far as possible. To mitigate the risk of flooding from surface water and anticipated effects of climate change, the Development will incorporate SUDS to manage storm water and reduce pre-development discharge rates.
- 9.99 Sustainable urban drainage systems have been incorporated into the proposal in the form of green/brown roofs, pervious surfaces, rainwater harvesting, filter drains, and rain gardens. Green roofs on upper levels would feed the water onto 'blue roofs' or geocellular storage at

- podium levels. This water would then be led into large underground attenuation tanks, located under amenity spaces, before being directed into the River Rom.
- 9.100 Overall, it is considered that the proposed SUDS measures are satisfactory and these are to be secured via condition. The Environment Agency has advised that the construction and mitigation measures contained in the submitted Flood Risk Assessment and technical notes provided via the EA pre-app for the naturalisation of the River Rom are acceptable. As such, it is considered that the proposal would not increase flood risk and therefore accords with policies of the London Plan, SI12 and SI13 of the London Plan and standard 37 of the Housing SPG.
- 9.101 Policy G5 of the London Plan sets an Urban Greening Factor (UGF) target score of 0.4 for residential and 0.3 for commercial. The proposal provides a UGF of 0.4062 exceeding both of these targets. This would be achieved through a range of urban greening measures, including public realm landscaping, trees, natural vegetation, tree planting, pocket parks, podium courtyard spaces and naturalisation of the River Rom. Finally, should outline planning permission be granted a condition would be imposed seeking UGF assessment for phases 2-6 of the proposals.

#### **Environmental Issues**

#### Land Contamination

- 9.102 The Council's Environmental Health Officer has raised no objections in relation to any historical contaminated land issues, air pollution or noise. The Environment Agency has also been consulted and has confirmed that there are no objections to the proposals by way of environmental matters.
- 9.103 A Contaminated Land study was undertaken with details submitted under the application. These were reviewed by the Council's Environmental Health officer who recommended conditions seeking a remediation strategy and verification report. It should also be noted that the site is previously developed land. Therefore some remediation and contamination works would be required to secure the site for future use. These will be secured via conditions.

## Air Quality

9.104 The proposed development is located within an area of poor air quality which suffers from high concentrations of nitrogen dioxide. Therefore it has been designated as an Air Quality Management Area (AQMA). To safeguard against additional unnecessary impacts to air quality, conditions are recommended to mitigate future impacts during the construction and operational phases of the development, including details to protect the internal air quality of the buildings as well as a requirement for ultra-low carbon dioxide boilers.

#### Noise

9.105 The Environmental Health Noise officer has reviewed the Noise report submitted which states that given the location of the site there is unlikely to be significant noise generated that may represent greater harm to neighbouring residents. Therefore subject to conditions governing future machinery use the proposed development would be acceptable on noise grounds. These conditions would be imposed should planning permission be granted.

#### Archaeology

9.106 The accompanying Heritage Statement considers both above ground and below ground (archaeology) heritage. The development could cause harm to archaeological remains and field evaluation is needed to determine appropriate mitigation. It therefore recommended the imposition of a two stage archaeological pre-commencement condition as a safeguard measure.

## **Sustainable Waste Management**

- 9.107 London Plan Policy SI7 seeks to minimise waste and encourage the reuse of and reduction in the use of materials. The Mayor seeks to ensure that there is zero biodegradable or recyclable waste to landfill by 2026 and meet or exceed the municipal waste recycling target of 65 per cent by 2030; and achieving a minimum of 95% reuse/recycling/recovery rate for construction and demolition waste. Policy 35 requires all major development proposals must be accompanied by a Waste Management Plan which demonstrates how the criteria set out below will be achieved:
  - i. Provide adequate internal storage space within their premises to enable the occupiers to separate, store and recycle their waste;
  - ii. Provide adequate, secure, external or communal storage facilities on site which allow for the separate storage and collection of waste, reusable items, recyclable materials and compostable waste;
  - iii. Include on-site waste management, which minimises the need for waste transfer, where it is feasible to do so;
  - iv. Allow for convenient and safe access to manage waste, including for older persons or persons with disabilities;
  - v. Allow for convenient and safe access for waste collection services:
  - vi. Implements high quality design solutions to minimise the adverse visual impact of waste facilities onsite;
  - vii. Enable waste from mixed-use schemes to be segregated in separate secured areas;
  - viii. Provide innovative solutions to reduce waste at source.
- 9.108 The application submission is accompanied by a Delivery and Servicing Management Plan (DSMP). The DSMP details that that all deliveries and servicing will be undertaken within the Site, as will refuse collection including the use of an underground refuse system (URS).
- 9.109 The Council's Street Management in charge of waste management have reviewed the proposed waste strategy for both the residential and commercial aspects of the development, the collection of bins and storage facilities which are to be provided in communal stores and secure storage stores located across the ground floor of the site and use of URS, as shown in the Design and Access Statement and consider it to be satisfactory subject to imposition of relevant conditions in the case of an approval.
- 9.110 Overall, it is considered that the proposed development will provides a suitable waste strategy that meets the requirements of the London and Local Plans.

#### **Accessibility and Inclusivity**

- 9.111 Policy D5 of the London Plan requires that all new development achieves the highest standards of accessibility and inclusive design, whilst Policy DC7 of the Havering Development Control Policies seeks 10% of all new homes to be wheelchair accessible.
- 9.112 Further, Policy D7 of the London Plan seeks all new homes to meet the Building Regulations M4(2) standard for 'Accessible and adaptable dwellings' and 10% of the dwellings shall be designed to meet the M4(3) standard for 'Wheelchair user dwellings

9.113 With regards to the detailed application, details submitted with the application demonstrate that the development could meet the above requirements. As per the outline application, full details of site levels and designs of individual buildings are not before the Council for consideration at this stage. However, it is anticipated that accessible site levels for the public realm should be able to be created and a condition is therefore recommended to ensure that an accessibility scheme is provided with each reserved matter application. It is also recommended that a condition is imposed to ensure that all dwellings comply with Policy D7 of The London Plan on Accessible housing with 10% of dwellings meeting Part M4(3) 'wheelchair users dwellings' compliance. Applicable conditions would be imposed in the case of an approval.

#### Secure by Design

- 9.114 Policy D11 of the London Plan states that Development proposals should maximise building resilience and minimise potential physical risks, including those arising as a result of extreme weather fire, flood and related hazards. Development should include measures to design out crime that in proportion to the risk deter terrorism, assist in the detection of terrorist activity and help mitigate its effects. These measures should be considered at the start of the design process to ensure they are inclusive and aesthetically integrated into the development and the wider area. The above mentioned policy piece together reasoned criteria's for applicants to adopt the principles and practices of Secure By Design (SBD). More detail on the implementation of the above policy is provided from LBH's SPD on 'Designing Safer Places' 2010, this document which forms part of Havering's Local Plan was produced to ensure the adequate safety of users and occupiers by setting out clear advice and guidance on how these objectives may be achieved and is therefore material to decisions on planning applications.
- 9.115 Detailed drawings of building design and layout are not before the Council for consideration at this stage. However, it is necessary to consider the extent to which the submitted Parameter Plans and Design Code deal with secured by design issues.
- 9.116 The majority of the site would be developed in a simple block structure, which is typical of the area. The Design Code includes stipulations that buildings with active frontages should surround the principal public spaces in the development and the illustrative masterplan indicates that an acceptable residential layout can be provided in terms of natural surveillance of streets, spaces and parking courtyards. Further consideration will normally be given to this issue at reserved matters stage
- 9.117 In keeping with these policies officers have consulted the Metropolitan Police's Designing Out Crime team to review the submitted application. They have commented that the application is acceptable subject to conditions stipulating that prior to the commencement of development the applicant shall be required to make a full and detailed application for the Secured by Design award scheme and thereafter adhere to the agreed details following approval.
- 9.118 A request for detailed information relating to Secured by Design measures is to be secured by condition in the case of an approval, including measures to ensure that the public open spaces, including they are adequately lit and further consideration of the layout of these spaces will be undertaken on consideration of any reserved matters applications. It is therefore considered that an acceptable arrangement would likely to be provided throughout the scheme.

## 10.0 Financial and Other Mitigation

- 10.96 The heads of terms of the Section 106 agreement have been set out above. These are considered necessary to make the application acceptable, in accordance with policy DF1 of The London Plan 2021 and policy 16 of the Havering Local Plan 2021.
- 10.97 The proposal would attract the following Community Infrastructure Levy contributions to mitigate the impact of the development:
- 10.98 The Mayor's Community Infrastructure Levy (MCIL1) was introduced in 2012 to help finance Crossrail and on 1 April 2019 the new, replacement charging schedule (MCIL2) came into effect in order to fund Crossrail 1 (the Elizabeth Line) and Crossrail 2. If approved, the proposed development would be subject to (CIL) applied at a rate of £25 per square metre of additional gross floor area.
- 10.99 The London Borough of Havering's CIL was adopted in September 2019. Open market residential development will attract a levy of £125 per sqm of net additional floor space. If approved, the proposed development would be subject to (CIL) applied at a rate of £125 per square metre of additional gross floor area.
- 10.100 The applicant has provided a breakdown of the proposed buildings, which could result in the following CIL payments:

Planning obligation	Monetary contribution
Mayoral CIL	£2,084,125
Borough CIL	£10,420,625

10.101 As this is an Outline application, liability to pay CIL only arises once Reserved Matters applications are approved.

## **Equalities**

- 10.102 The Equality Act 2010 provides that in exercising its functions (which includes its role as Local Planning Authority), the Council as a public authority shall amongst other duties have regard to the need to:
  - Eliminate discrimination, harassment, victimisation and any other conduct that is prohibited under the Act;
  - Advance equality of opportunity between persons who share a relevant protected characteristic and persons who do not share it; and
  - Foster good relations between persons who share a relevant protected characteristic and persons who do not share it.
- 10.103 For the purposes of this obligation the term "protected characteristic" includes:- age; disability; gender reassignment; pregnancy and maternity; race; religion or belief; sex; and sexual orientation.
- 10.104 Policy CG1 of the London Plan also seeks to support and promote the creation of an inclusive city to address inequality.

- 10.105 Therefore in recommending the application for approval, officers have had regard to the requirements of the aforementioned section and Act and have concluded that a decision to grant planning permission for this proposed development would comply with the Council's statutory duty under this important legislation.
- 10.106 In light of the above, the proposals are considered to be in accordance with national regional and local policy by establishing an inclusive design and providing an environment which is accessible to all.

#### 11.0 Conclusions

- 11.1 This comprehensive proposal has been developed through pre-application and public engagement exercises over the last 3 years.
- 11.2 This principle of enabling development is a recognised within the Local Plan as being legitimate in appropriate circumstances. The proposals, alongside the mitigation measures and controls are, overall, considered to result in the delivery of positive, long term benefits for the Borough that are consistent with the sites location within the Heart of Havering, Area for strategic development.
- 11.3 The proposed development would bring forward a level of open market and affordable housing in a sustainable area which is supported in tandem by a new two form entry school (considered under P2071.22) linked by legal agreement. Through appropriate planning conditions an acceptable level of industrial floorspace will be maintained which ensures an acceptable level of employment opportunities of the LSIS allocation. Furthermore, the proposal would see a significant improvement to the natural environment through the naturalisation of the River Rom which borders the site.
- 11.4 The application material, including the Environmental Information contained within the Environmental Statement, traffic assessment and Design Code that the quantum, type, scale, density and mix of uses can be achieved, subject to suitable controls (including off site infrastructure provided through the S106 agreement) without significantly harming environmental, amenity and economic conditions in the borough
- 11.5 Officers have engaged with and considered carefully the representations from those likely to be affected by the proposals and, in partnership with the applicants, have sought to identify ways of addressing or mitigating such impacts to an acceptable level. Although there still remains shortfalls to existing occupier's amenity it is considered there to be sufficient factors to weigh against the harm. Concerns surrounding transport impacts on the surrounding road network in particular, are proposed to be addressed by a comprehensive funding package that will enable a suite of measures.
- 11.6 Complementary health as part of applicable CIL payments, are also proposed to mitigate the demands placed on existing health infrastructure that would be affected by the development.
- 11.7 The proposals would deliver, architecture and landscape design that would be complementary to the context of the site and serve to lift the appearance of the wider area harmonising with the Rom Valley Way.
- 11.8 The re-development of the site would deliver connections, energy and increased activity to this part of Romford. It is envisaged that significant improvements to the local environment will take place with integration between the site and the town as a whole would be enhanced through improvements to connectivity to the town centre and the railway station, Rom Valley Way and more widely, with the proposed highway improvement scheme. The proposal would

deliver up to 840 new homes which will be located on a previously developed site. In brief, a mixed use development is being brought forward which includes community facilities such as shops, cafes, bars, opportunities for informal play within various pocket parks and improvements / naturalisation of the River Rom.

11.9 Whilst some elements of the proposals are not, in isolation, supported by the policy framework, having regard to the significant, economic and regeneration benefits derived through the development, the potential environmental and physical effects of the development (and their scope for mitigation) and the provisions of the NPPF and the adopted and Local Plan, the proposals are nevertheless considered to represent a viable, and on balance acceptable form of development. Subject to the appropriate referral of these proposals to the Mayor of London, the proposed planning conditions and the prior completion of a S.106 agreement, the application is recommended accordingly for approval.



# Strategic Planning Committee

## 7 December 2023

**Application Reference:** P2071.22

**Location:** The Seedbed Centre, Unit E5

Davidson Way

Ward St Albans

**Description:** Outline planning application with all matters

reserved for the demolition of existing buildings and structures and redevelopment to create a 2 Form Entry School of up to 4 storeys including all

associated works

Case Officer: Richard Byrne

**Reason for Report to Committee:** In the public interest as this application is linked with

P2072.22 which is also on this Committee Agenda.

#### 1.0 SUMMARY OF KEY REASONS FOR RECOMMENDATION

- 1.1 This report considers the principle of a new school on land at Rom Valley Way in Romford, the site known as The Seedbed Centre. Outline planning consent is sought with all matters reserved for the demolition of existing buildings and structures and redevelopment to create a 2 Form Entry School of up to 4 storeys including all associated works.
- 1.2 The application site sits within a wider masterplan area where outline permission (application P2072.22) is being sought for the redevelopment of the adjoining site for a mix of uses built over 3-12 storeys to include up to 840 residential units (Class C3), 3,000sqm light industrial (Class E) and general industrial (Class B2) uses, retail / restaurant / cafe up to 200sqm, medical facility (Class E) up to 378sqm, associated landscaping, public realm, parking, refuse storage and other associated works.

- 1.3 All matters are reserved, the outline planning application (OPA) sets out the following principles for the outline part of the site:
  - Demolition of one building which predominantly occupies the southern part of the site.
     However the demolition is linked with the wider removal of buildings within the masterplan area which extends south to the River Rom;
  - Erection of a new two form entry primary school with a maximum floorspace of 3781 square metres.
- 1.4 The following report will set out the material planning considerations and give a detailed review of the proposed development. Furthermore, this report will consider the potential environmental impacts, which can be positive or negative, as addressed by the submitted Environmental Impact Assessment and the accompanied Environmental Statement which covers the application site and the wider masterplan area.
- 1.5 The approach to site layout, height and massing represents an acceptable approach given the location of the site and how it intrinsically links with the masterplan area. This initial scale and design of the proposals were reviewed by the Council's Quality Review Panel on 15 February 2022 and by Members of the Strategic Planning Committee on 21 July 2022.
- 1.6 The recommended conditions and Heads of Terms would secure future policy compliance by the applicant on the site and ensure any unacceptable development impacts are mitigated.
- 1.7 Officers consider the proposal to be acceptable, subject to the planning obligations and conditions.

#### **RECOMMENDATION**

1.8 That the Committee resolve to GRANT outline planning permission subject to:

The prior completion of a legal agreement pursuant to Section 106 of the Town and Country planning Act 1990 (as amended) and all other enabling powers to secure the following planning obligations:

- Travel Plan;
- Carbon offset;
- Employment and Training; and,
- Legal Costs, Administration, Indexation and Monitoring.
- 1.9 That the Director Planning is delegated authority to issue the outline planning permission and impose conditions [and informatives] to secure the following matters:

#### **Conditions**

- 1. Outline Time Limit
- 2. Submission of reserved matters
- 3. Approved Drawings, including parameter plans
- 4. Biodiversity and Landscape Management Plan (Including construction phase and biodiversity enhancements of the scheme which exceeds the minimum 10% over the biodiversity net gain target, recommendation in line with the London Plan)
- 5. School Design Code
- 6. Materials
- 7. Site Levels

- 8. Accessibility statement and management plan
- 9. Secured by Design
- 10. Delivery and Servicing Plan
- 11. Boundary Treatments
- 12. Energy Statement Compliance
- 13. External Lighting Scheme
- 14. Noise Protection
- 15. Air Quality
- 16. Site investigation Land Contamination
- 17. Contaminated Land
- 18. Flood Risk / Surface Water Drainage
- 19. Sustainable Drainage Systems (SUDs)
- 20. Car Parking and Servicing Plan (including disabled parking provision, pick up and drop off parking area serving the new school, and the enlarged staff car parking area)
- 21. Parking Management Plan
- 22. Electrical Charging Points
- 23. Cycle Storage
- 24. Demolition, Construction Management and Logistics Plan
- 25. Storage and collection of refuse
- 26. Urban Greening Factor
- 27. Accordance With Ecological Appraisal Recommendations
- 28. Use Class School only
- 29. Odour control
- 30. Circular Economy Statement, monitoring report and completion report
- 31. Whole Life-Cycle Carbon Assessment
- 32. GLA 'Be Seen' energy monitoring requirements
- 33. Surface water on the highway
- 34. Future management and maintenance of the proposed streets
- 35. Archaeology

## 2.0 SITE AND SURROUNDINGS

- 2.1 The application site is located between the eastern side of Rom Valley Way and the River Rom. The site straddles the northern section of The Seedbed Centre, Davidson Way and southeast corner of the car park for Homebase retail store to the north. The site itself is occupied by industrial buildings associated with The Seedbed Centre, hardstanding for car parking, a carriageway and footways.
- 2.2 To the north of the site is a Homebase retail warehouse with ancillary parking. North of the Homebase site on Old Church Road (the Ring Road) is the Bridge Close site with proposed development currently at pre-application stage (PE/00213/2017 a mixed use development including up to 1,070 homes, a school and commercial units). To the east of the site, on the other side of the River Rom is the local listed building 'Page Calnan at 222-226 South Street and residential properties such as Victorian Villas on South Street and also the apartment block The Maltings. This area is predominantly suburban 2 to 3-storey residential dwellings and 4-storey apartments fronting South Street, with car parking and back gardens on the eastern bank of the river.
- 2.3 To the west, is the Rom Valley Way, a busy four lane highway. In between Queen's Hospital and Rom Valley Way is the former Ice Rink Site which has an extant permission for (Block A) for a total of 146 residential units (Class C3), retail/restaurant unit (Class E), medical or neighbourhood centre (Class E(e), F2); energy centre (sui generis); parking, access from the southern roundabout and temporary road access arrangements and Outline permission for site preparation for erection of six blocks (Blocks B to G) of up to 826 residential units (Classes C3) including up to 223 later living/extra care/residential units (Classes C2/C3);

medical/hospital facility (Class C2/E(e)), flexible retail and cafe space (Class E), gym facilities for residents and NHS Staff (Class E), Medical/neighbourhood centre (Class Ee/F2); energy centre, basement, associated landscaping, car parking, refuse storage and other associated works with all matters reserved)..

- 2.4 The Seedbed Centre is identified as a Locally Significant Industrial Site (LSIS) and falls within the Romford Strategic Development Area and London Plan Opportunity Area. The masterplan site is irregularly shaped 3.10ha, with the school site measuring 0.22ha. The site is located to the south of Romford Town centre and some 500m from Romford Railway Station. There is a PTAL rating for the site of 6a (Excellent), where 0 indicates extremely poor access to public transport and 6b indicates excellent access to public transport.
- 2.5 The River Rom corridor to the east of the site is located within Flood Zone 2/3a. There are no listed building at or near the site and it does not fall within a Conservation Area; however, the site does fall within Havering Archaeological Priority Areas (1).
- 2.6 The site slopes down from the east to the west and north to the south, with maximum levels of difference of approximately 1.5m. There is a drop in levels from the site down to the River Rom of between 1 and 1.5m.

#### 3.0 DESCRIPTION OF PROPOSAL

- 3.1 This application solely relates to the provision of a 2 form entry school which is intrinsically linked to the outline application P2072.22 on the Seedbed Centre site, the Rom Valley Retail Park and also to the future redevelopment of the Homebase site to the north.
- 3.2 This application has been submitted separately due a difference in land ownership. The applicant considers that it is not necessary for the joint landowner to enter into a Section 106 pertinent to matters relating to the residential, commercial and other planning obligations that would normally make a development acceptable. As such by limiting this application to a new school it keeps any requirements as a result of a legal agreement solely with the applicant.
- 3.3 The application has been submitted as an outline application with all matters reserved relating to Access, Appearance, Layout, Landscaping and Scale. The scheme proposes the demolition of existing buildings and structures and redevelopment to create a two Form Entry Primary School of up to 4 storeys.
- 3.4 The primary school is proposed to provide 2,225 square metres (Gross Internal Area GIA) of education related spaces which comprises teaching, resource areas, halls, dining, PE staff and storage areas. A further 1,162 squares metres (areas include toilets, kitchen facilities, circulation space and internal walls) are included which results in a gross internal area of up to 3,387 square metres.
- 3.5 External teaching and play space is shown indicatively to be placed on the top storey of the school building. Ground floor external circulation space is shown on the north side of the built form. A further external space is shown on the southern side which acts a gathering place for students, teachers and parents. Although not publicity accessible it integrates with the wider masterplan area.

#### 4.0 PLANNING HISTORY

4.1 A planning history search revealed an extensive planning background, as this application seeks the complete re-development of a particular site, the specific historical permissions issued to the land in question are not considered overly relevant in this instance, except for:

- P0891.87 Outline application for the development of part for residential purposes and the remainder for non-food retail warehousing together with ancillary car parking and servicing. Approved 23<sup>rd</sup> September 1987.
- E0031.18 Certificate of Lawfulness for the existing use of eight units as light industrial (Class B1c). Approved 12<sup>th</sup> December 2018.
- E0030.18 Certificate of Lawfulness for the existing use of eight units as Office (Class B1a). Approved 12<sup>th</sup> December 2018.
- P1226.20 Outline planning application incorporating details of access to the site and with all other matters reserved for a comprehensive phased mixed-use development as set out in the Development Specification (August 2020) comprising demolition of existing buildings and structures and redevelopment of the site for a mix of uses comprising business and employment uses, (within Use Classes B1(a), B1(b), B1(c) up to 7,804sqm); residential dwellings (within Use Class C3 up to 1,072 units); energy centre (Sui Generis use up to 801sqm); retail and restaurant uses (within Use Classes A1, A2 and A3 up to 339sqm); community uses (Use Class D1); health centre (Use Class D1 up to 1,761sqm); together with public open space including the provision of a riverside walkway; inclusion of basement space, storage; associated car and cycle parking; alteration of existing pedestrian and vehicular access and means of access and circulation within the site; together with new private and public open space and site preparation works. Application withdrawn May 2021.

#### **Pre-Application Discussion**

4.2 Prior to the submission of this planning application, the applicant has engaged with LBH planning and design officers over 2 years for the masterplan site and school site. The applicant has entered into a Planning Performance Agreement (PPA) with the Council to formalise the pre-application stage of engagement in respect of the proposals. Pre-application discussions have taken place with Council officers, TfL, the Greater London Authority (GLA) and other statutory consultees under the terms of the PPA.

QRP - 15 February 2022		
QRP Comments	Officer comments	
The panel is generally supportive of the proposed location of the primary school, but has some concerns about its deliverability since it is reliant on the success of another application on the adjacent site (the Homebase site). Splitting the site between neighbouring landowners will create potential delivery issues for the two site owners, as well as the local authority, and this should be reviewed carefully.	The deliverability of the school would be secured through a S.106 Legal Agreement given Havering Council first option to develop the site. Should that not be the case the Legal Agreement would secure an off-site financial contribution.	
The panel notes that multi-storey primary schools can be successful, but require careful treatment: the school proposed for the nearby Bridge Close site could be a positive example on which to draw. Given that this will be an outline application, the applicant should test the proposition and satisfy the planning authority it can deliver a satisfactory outcome.	The Council is satisfied that a multi-storey can operated successfully on this site.	

The panel feels that, if the layout requires amendment to accommodate the uses on site and the redistributed massing, a stand-alone school could be successfully located in the south east corner of the site. This would have the advantage of minimising overlooking and overshadowing, as well as allowing for more generous dedicated public space. The panel notes that this might require a 'school street' approach to be taken to the central spine road.

Following further discussions of all parties it was agreed that the proposed location for the school is the most suitable.

SPC – 21 July 2022	
SPC Comments	Applicant remarks
What will be the parking provision?	The London Plan does not specify parking standards for educational (school) use, however there is a requirement for at least one on/off-street disabled persons parking bay, which will be provided The parking proposals reflect the council's Strategy & Concept Design for Rom Valley Way and are supported by the GLA. Active travel (walking and cycling) will be promoted, as will the use of nearby public transport.  An option has been shown within P2072.22 that there is potential for three further parking spaces to be sited close to the school.
Will there be at least 100m running space?	The school building is not designed in detail at this stage. The team has looked at several precedent examples where primary schools have been delivered on urban plots that have playgrounds/pitches at multiple levels (including the roof), which cater for all types of sport and outside play.

4.3 Following previous Pre-App and QRP comments, the design team attended post submission meetings with Council urban design officers to address previous concerns raised. Through this process the design team made updates to improve the quality of the scheme. Urban design officers are satisfied that these updates have created a scheme of acceptable quality that integrates appropriately within the surrounding context.

## 5.0 Environmental Impact Assessment (EIA)

- 5.1 The development falls within the thresholds set out in Schedule 2 of the Town and Country Planning (Environmental Impact Assessment) Regulations 2017 (the EIA Regulations), whereby an EIA is required for the purposes of assessing the likely significant environmental effects of the development. A Scoping Opinion was issued by the Council on the 3<sup>rd</sup> July 2021, commenting on the approach and methodology for assessing the impact of the following environmental topics:
  - Transport;
  - Air quality;
  - Noise and vibration;
  - Ground conditions;
  - Water:
  - Ecology;

- Wind;
- Landscape, townscape and visual amenity;
- Socio-economic;
- Archaeology;
- Waste management; and
- Climate change and renewable energy.
- 5.2 An Environmental Statement (ES) has been submitted as a supporting document to the application, which includes environmental information under the above topics. Officers are satisfied that this complies for the purposes of Regulation 3 of the EIA Regulations and detailed consideration of this information is undertaken in the below appraisal sections.

## 6.0 Community and Stakeholder Engagement

- A Statement of Community Involvement (SCI) accompanies the application and this document explains the programme of public consultation and community engagement carried out prior to the submission of the application. As part of its programme of community engagement, the applicant has initiated a number of public consultation exercises. This included:
  - Newsletters (4272 copies of the newsletter were posted to residential properties and businesses) providing information about the proposed development and directions to a dedicated website where they could see more information;
  - Emails were sent to local politicians, providing them with details of the proposed development and offering them a virtual presentation of proposals;
  - The applicant conducted their own consultation process, of which 248 people completed feedback forms. 231 of these came through the website and 17 of these came through physical feedback forms at the public consultations on 14th and 16th May.
  - Survey of business tenants on the Romford Seedbed Centre (April 2022);
  - Online public consultation (May 2022);
  - Physical public exhibition events held at the Seedbed Centre, Romford. 14th May, 10am
     2pm and 16th May, 2pm 8pm;
  - Consultation contact phone number, email address and Freepost address a way for residents, businesses, and other local stakeholders to raise questions, provide feedback and request more information;
  - Hospital trust engagement (June 2022);
  - Article in local Romford Recorder, including follow up article post consultation (May and June 2022); and
  - Strategic planning committee developer presentation (July 2022).
- 6.2 The applicant's response to the issues raised in the course of the public engagement contained in the SCI unsurprisingly relates more to the wider mixed use scheme and so those comments are not listed here. However, the SCI does acknowledge that there was general support for the proposed primary school.

#### 7.0 CONSULTATION RESPONSE

7.1 A summary of the consultation responses received. It is noted that in GLA's response to P2072.22 it was stated this application for the proposed school is not referable.

#### **Anglian water**

No comment

#### **Thames Water**

No objection – advice provided on proximity to public sewers and surface water drainage

#### **London Fire Service**

- No additional fire hydrants are required
- Provides advice regarding access and manoeuvrability
- Provision of fire hydrants and other facilities must be in accordance with the current version of Building Regulations and Approved document B

## **Environment Agency**

No objection

## **Street Naming and Numbering**

• This application will require to be street named and numbered

## **Historic England – (GLAAS)**

- Notes that there is a potential for riverside and settlement archaeology
- Development could cause harm to archaeological remains and field evaluation is needed to determine appropriate mitigation
- Considers a two-stage archaeological condition would provide acceptable safeguard.

#### LBH Waste and Recycling

- No domestic waste associated with the application;
- Should provide suitable waste collections, provides guidance

## **Place Services (Heritage)**

- The existing buildings on the site of the proposed development are not of any heritage value. Therefore, I have no objection to the demolition of these.
- The proposed four storey school building may appear in the backdrop of the locally listed Page Calnan Building at 222 South Street. However, it is considered this would not lead to considerable harm to the setting of the heritage asset. Therefore, no objection is raised on the grounds of built heritage.
- Considered the impact on the locally listed buildings at South Street. Subject to the detail
  height and massing, the development may be visible from these locally listed buildings but
  it is unlikely that the proposed school buildings would feature in views of these within which
  they are appreciated. As such, the scheme would not affect their significance.

#### Place Services (Ecology)

• We are satisfied that there is sufficient ecological information available for determination of this application. No fundamental to the proposal subject to applicable conditions.

Officer comment: Noted and appropriate condition and informatives suggested.

#### **LBH Education**

- Application is not clear regarding what condition the school site will be in when it is handed over to the Council for construction. This needs to be clarified. Would expect the site/land to be made ready prior to handover to the Council so that construction could commence immediately.
- The space earmarked for the school needs to be compliant with DfE space standards for primary schools as per Building Bulletin 103: Area guidelines for mainstream schools. The space identified needs to be large enough for a 2FE primary school as per BB103.

#### **LBH Environmental Health**

• No objection recommend conditions to secure the submission of a Phase I and II site

investigation and if containments found a Phase III report followed by a verification report. Furthermore, a condition to assess any unforeseen contaminants found followed by a verification report to remediate the site.

## **LBH Highways**

- Following a careful review of the documents provided to the Highway Authority as part of the above planning application, no significant adverse effect upon the Public Highway should result from this proposal, should it gain benefit of Planning Permission.
- Accesses should be sealed and to be drained away from the highway in a bound material
  for a minimum of 5m back from the existing footway. The vehicular access shall be laid
  out and constructed in accordance with the Havering Council construction specification.
  Surface water from private roads/ driveways areas must not discharge onto the public
  highway, and appropriate intervention must be provided. Please demonstrate a method at
  the boundary of the private and public highway of the access.
- Subject to this, the future reserved matters application to provide access details and car
  parking and turning arrangements that meets Havering parking standards.

#### **National Gas**

No National Gas Transmission assets affected in this area

## **Police Designing Out Crime Officer**

 No objection to the proposed development, subject to the specific concerns stated in Section 3 being addressed, and a Secured by Design (SbD) planning condition being attached to the permission as detailed in Section 4. This is to focus the minds of the developer towards security and crime prevention, in turn ensuring that such measures are not value engineered out at a later stage of the construction process.

#### **Romford Civic Society**

- It is noted that the proposed school is very close to the proposed public walkway by the river, and wonder whether guidance has been sought on children's safeguarding issues arising from this? We note that these issues could probably be resolved were the school to be set further into the centre of the site and a broader buffer with paths provided along the edge of the river, as suggested in our comments on the proposal at the Seedbed Centre.
- It is strongly felt that the architects should be retained for the whole duration of the design and build of the school, until it has been completed, to give advice on materials and other design issues which will inevitably arise during the process.

#### 8.0 LOCAL REPRESENTATION

- 8.1 The application was advertised via a Press Notice and Site Notice displayed at the site for 21 days.
- 8.2 A total of 177 notification letters were sent to neighbouring properties regarding this application.
- 8.3 6 neighbour representations (objection) have been received via the Council's consultation process.
- 8.4 The following issues were raised in representations that are material to the determination of the application, and they are addressed in substance in the next section of this report:

- Increase traffic on the local road network and inhibit access to the hospital for traffic and ambulances
- Loss or privacy for houses on South Street
- Proposed school should not exceed two storey in line with existing buildings
- Unclear of the condition of the school site when it is handed to the Council for construction
- The space for the 2e school needs to be compliant with DfE space standards as per Building Bulletin 103
- Overbearing impact to South Street
- Will ruin the special heritage interest of the 230-268 South Street which are listed on the Havering Heritage Asset Register (buildings of local heritage interest);
- Reduction of sunlight and shadowing of garden and properties, especially during the winter months
- Support advocated for the proposed school, however, it should be three storeys not up to four storeys;
- Discrepancy identified adjacent to the River Rom. Plans show the area as greenery but is currently flat concrete. Proposed school would go right up to the concrete edge.

#### 9.0 RELEVANT POLICIES

9.1 The following planning policies are material considerations for the assessment of the application:

#### National Design Guide

## National Planning Policy Framework (2021)

The National Planning Policy Framework (NPPF) sets out Government planning policies for England and how these should be applied. It provides a framework within which locally-prepared plans for housing and other development can be produced. Themes relevant to this proposal are:

- 2 Achieving sustainable development
- 8 Promoting healthy and safe communities
- 9 Promoting sustainable transport
- 11 Making effective use of land
- 12 Achieving well-designed places
- 14 Meeting the challenge of climate change, flooding and coastal change
- 15 Conserving and enhancing the natural environment
- 16 Conserving and enhancing the historic environment

DCLG Policy Statement Planning for Schools Development 2011

Sport England Planning Policy Statement – Policy Guidance for Planning Applications for Development on Playing Fields

#### London Plan 2021

GG1 Building strong and inclusive communities

GG2 Making the best use of land

GG3 Creating a healthy city

GG6 Increasing efficiency and resilience

D1 London's form, character and capacity for growth

D2 Infrastructure requirements for sustainable densities

D3 Optimising site capacity through the design-led approach

D4 Delivering good design

D5 Inclusive design

D8 Public realm

D11 Safety, security and resilience to emergency

D12 Fire safety

D13 Agent of Change

D14 Noise

G1 Green infrastructure

G5 Urban greening

G6 Biodiversity and access to nature

G7 Trees and woodlands

**G9** Geodiversity

**HC1** Heritage

S1 Developing London's social infrastructure

S2 Health and social care facilities

S3 Education and Childcare Facilities

SI1 Improving air quality

SI2 Minimising greenhouse gas emissions

SI4 Managing heat risk

SI7 Reducing waste and supporting the circular economy

SI12 Flood risk management

SI13 Sustainable drainage

T1 Strategic approach to transport

T2 Healthy Streets

T3 Transport capacity, connectivity and safeguarding

T4 Assessing and mitigating transport impacts

T5 Cycling

T6 Car parking

T6.5 Non-residential disabled persons parking

T7 Deliveries, servicing and construction

T9 Funding transport infrastructure through planning

DF1 Delivery of the Plan and Planning Obligations

#### Sustainable Design and Construction (2014)

This SPG contains advice on natural resource management, climate change adaptation and pollution management. It reinforces similar policies contained within national and local planning policy.

## Optimising Site Capacity: A Design-led Approach LPG (2023)

Sets out how the design-led approach, set out in Policy D3 of the London Plan, should be applied. This approach is the process of setting site-specific design parameters and codes for development sites to provide clarity over the future design.

## Characterisation and Growth Strategy LPG (2023)

Provides information on how to carry out a borough or neighbourhood-wide character assessment (or study). This assessment should be used to inform a borough or neighbourhoods growth strategy, setting out how an area will change in the future. This includes identifying if and where there are locations where tall buildings may be appropriate.

#### Play and Informal Recreation SPG (2012)

This document sets out guidance on the quality of play space. Principles of this document are relevant to the school site.

#### Accessible London SPG

The Supplementary Planning Guidance (SPG) on Accessible London provides advice on

implementing inclusive design principles effectively, and on creating an accessible environment in London. This SPG has particular emphasis on the access needs of the capital's disabled and older people.

#### Havering Local Plan (2021)

The following policies should inform design of the proposed development:

- 1 Romford Strategic Development Area
- 7 Residential design and amenity
- 16 Social Infrastructure
- 17 Education
- 23 Transport connections
- 24 Parking provision and design
- 25 Digital Connections
- 26 Urban design
- 27 Landscaping
- 28 Heritage assets
- 29 Green infrastructure
- 30 Nature conservation
- 32 Flood Management
- 33 Air quality
- 34 Managing pollution
- 35 On-site waste management
- 36 Low carbon design, decentralised energy and renewable energy

## Havering Supplementary Planning Documents (SPDs)

Aspects of the following documents apply to the proposed development needs to be read in combination with newer mayoral guidance:

Sustainable Design and Construction (2009)

#### 10.0 MATERIAL PLANNING CONSIDERATIONS

- 10.1 The main planning matters raised by the application for consideration are:
  - Principle of the Development
  - Standard of Design and Layout and Impact on Views
  - Impact on the amenity of neighbouring land uses
  - Highway Matters and Sustainable Transport
  - Effect on designated and non-designated heritage assets;
  - Sustainability and Energy Efficiency
  - Ecology and Biodiversity
  - Urban Green Factor
  - Flood Risk and Drainage
  - Environmental Issues
  - Sustainable Waste Management
  - Accessibility and Inclusivity
  - Secure by Design
  - Other Planning Issues

#### **Principle of Development**

- 10.2 London Plan Policy S3 Education Facilities sets out that the Mayor will support the provision of education facilities to meet the demands of a growing and changing population to enable greater educational choice, and that the establishment of new schools, including academy and free schools, is strongly supported in this context. The policy identifies that development proposals which enhance education and skills provision will be supported, including new build, expansion of existing schools and changes of use to educational purposes. The policy confirms that proposals for new schools should be given positive consideration and should only be refused where there are demonstrable negative local impacts which substantially outweigh the desirability of establishing a new school and which cannot be addressed through the use of appropriate planning conditions or obligations.
- 10.3 In addition, the policy encourages the co-location of services between schools and colleges in order to maximise land use, reduce costs and develop the extended school or college's offer. This policy approach complements the NPPF which confirms that the Government attaches great importance to ensuring that a sufficient choice of school places is available to meet the needs of existing and new communities, and that local planning authorities should take a proactive, positive and collaborative approach to meeting this requirement, and give great weight to the need to create, expand or alter schools. Furthermore, to ensure that good quality education and childcare facilities to meet demand and offer educational choice London Plan Policy S3 requires boroughs to confirm that new developments are accessible and inclusive for a range of users, including disabled people, by adopting an inclusive design approach.
- 10.4 Havering Plan Policy 17 advocates proposals for primary schools and other education facilities will be supported where it can be demonstrated that the proposal:
  - i. Contributes to the delivery the Council's agreed Commissioning Plan for Education Provision and the Schools Expansion Programme;
  - ii. Is located within the community it is intended to serve and is accessible by public transport, walking and cycling;
  - iii. Is of a high quality design and provides a safe environment; and
  - iv. Provides, private, secure and safe outdoor amenity and playing space in line with Government building guidelines, which is located away from busy roads.
- 10.5 Where a new school is proposed, the Council will require facilities for early years' provision to be included on site where there is an identified local need.
- 10.6 The Children and Young People Education Place Planning Plan for the period 2023 sets out how Havering Council seeks to ensure there is sufficient capacity to meet demand for early years, primary, secondary, post-16, special school places and alternative provision places across the borough. This plan sets out the number of school places, both mainstream and specialist that Havering will need to provide over the plan period to ensure that the borough's statutory responsibility is met. The plan identifies that within Romford, Primary demand is driven by the new housing planned for this area. There is a need to ensure that the new schools planned to help meet the school place demand from the new housing are delivered at the right time.
- 10.7 There are seven primary schools in the Romford area. Of these, four have been expanded and one is a new school. All the primary schools in the Romford area that can be expanded, have expanded to their full capacity. There is no scope to further expand the existing schools to deliver the additional places required.
- 10.8 On national offer day 2021, only 1% of Romford primary school places were unfilled, thus demonstrating the existing pressure on schools within the Romford planning area. While it is

true that the birth rate in Havering has started to decline since 2015/16, the birth rate in Romford remains high, with the 2018/19 birth rate standing at 684, which is higher than the Romford birth rate in 2015/16 and earlier. This high birth rate locally indicates that demand for school places in the Romford area is likely to remain high. Further housing which may come forward in the future within the area will create additional demand for school places in addition to this.

- 10.9 The proposed two form primary school that will be located adjacent to the proposed new residential development of the Seedbed and Homebase sites and close to existing residential areas will provide the facilities to meet an identified local educational need. The delivery of the school would be controlled through the legal agreement for this site and that relating to the wider Seedbed site and future residential redevelopment of the Homebase site. The development takes an inclusive design approach where access is level and would be in accordance with the Equality Act 2010/Part M requirements.
- 10.10 It is therefore considered that the principle of educational development on the site complies with the relevant policies of the development plan and the guidance set out in the NPPF.

## Standard of Design and Layout and Impact on Views

- 10.11 The NPPF states (paragraph 134) that 'permission should be refused for development of poor design that fails to take the opportunities available for improving the character and quality of an area and the way it functions, taking into account any local design standards or style guides in plans or supplementary planning documents'. Paragraph 133 states that 'applicants will be expected to work closely with those directly affected by their proposals to evolve designs that take account of the views of the community' and this is reinforced in London Plan Policy GG1, which seeks the involvement of local communities and stakeholders in the planning of large developments.
- 10.12 Policy D3 of the London Plan encourage the optimisation of sites through a design-led approach, having regard to local context, design principles, public transport accessibility, and capacity of existing and future transport services. The higher the density of a development, the greater the level of design scrutiny that is required, particularly qualitative aspects of the development design, as described in Policy D4 of the London Plan. This is echoed in Policy 26 of the Local Plan.
- 10.13 Policies D3 and D4 of the London Plan require that buildings, streets and open spaces should provide a high quality design response that has regard to the pattern and grain of the existing spaces and streets in orientation, scale, proportion, appearance, shape and form. This is echoed in Policy 26 of the Local Plan.
- 10.14 The outline application is submitted with all matters reserved for future determination; the detailed design, layout and elevational form of buildings is not before the Council. Given this application is linked to the outline application for the development of the remaining Seedbed Centre and Rom Valley Way Retail Park the design response has focused on the school and the wider aspiration of the masterplan area. The combination of the individual and holistic approach seeks to explain the approach to design and layout within the key documents:

**Parameter Plans** – These set design parameters in terms of site layout, maximum building height and provision of open space.

**Design Code** – Sets out detailed design guidance for future phases on matters such as massing and scale, frontage, access, orientation, amenity, architectural character and materials.

**Indicative Plans –** Provide an indication of how the development could come forward. These demonstrate that sufficiently scaled and proportioned internal spaces can be achieved in line

with BB103 guidance from the Department of Education.

**Design and Access Statement** – Provides a narrative as to the vision, objectives, design principles and key design elements of the scheme, including masterplanning and site layout, open space, character areas and landscaping.

## Scale, Massing and Design within wider area and masterplan site

- 10.15 The wider Masterplan area has been considered principally against London Plan Policy D9 and Havering Local Plan 1 given the proposed heights shown on the parameter plans.
- 10.16 The proposed mixed use development within which the school will be cited has undergone extensive Pre-App and Post-Submission discussion with Officers. The relatively high density of the masterplan area represents a significant change in the character of the area, and therefore led to a strong focus on heights and massing during these discussions. Negotiations have led to a fairly substantial reduction in density (since early stage of Pre-App meetings), to help the scheme to integrate more comfortably with the surrounding area thereby adopting a design-led approach to the scheme to establish an appropriate layout and massing, prioritising the delivery of new public realm and communal space and enhancing connectivity between the town centre and along the River Rom. The scheme is comprised of six mixed use blocks arranged around a central spine road and park / open space areas that will provide a space for the local community that is sheltered from the activity in the surrounding road network.
- 10.17 The proposed school would have a maximum height of 33.40 metres AoD which equates to a maximum of four storey which would sit in the north of the masterplan site area.
- 10.18 The proposed school echoes the approach of the masterplan direction where the development would sit within the context of the wider development envelope. Taking a holistic approach the gradual lowering of the building height towards the north staggers the built form. Given the school site is adjacent to the edge of the masterplan area the lowered height also assists with the built form edge with the River Rom.
- 10.19 The external space to the north of the building provides a soft recess edge between the built form and the site boundary. The area on the southern side of the building provide a gathering space normally associated with educational building that integrates with the northern edge of the masterplan area integrating with the adjacent open space.

## Architectural expression

- 10.20 Greater flexibility at Reserved Matters stages for the school is likely to be required, therefore the parameter plans and design code are less prescriptive than information provided for housing and commercial uses in the wider outline (P2072.22). However, indicative proposals, and design guidance on materials and architectural detailing demonstrate a high standard of design. Officers are satisfied that the information provided is sufficient to allow a high quality scheme to come forward and Reserved Matters stages.
- 10.21 Overall, in terms of detailed architectural design, it is considered that the proposal has been carefully considered and subject to the conditions outlined above, would achieve a design that enhances the character of the buildings and the surrounding area.
- 10.22 Other than future confirmation of materials as outlined above, it is considered that a high quality development could be achieved and as such, the height and massing of the scheme would be acceptable.

#### Quality of public realm and external spaces

- 10.23 A key update to the massing strategy of the wider scheme during the PPA process was to reduce the height of blocks neighbouring the school to achieve improved daylight/sunlight and reduce overshadowing. This means it has been demonstrated that the school playground complies with BRE guidance to achieve a minimum of 2 hours sunlight on 21st March.
- 10.24 Given the relatively high density nature of the proposal, the scale of external play space is limited, and likely to fall below minimum requirement set out by the BB103 guidance from the Department for Education. Therefore, it is important that the playgrounds set out in the outline application represent a minimum quantum of provision that is maintained at Reserved Matters stages. The proximity to the main play spaces in the wider outline scheme help to mitigate issues relating to the scale of school playgrounds.
- 10.25 The proposed school will be approached through the wider outline proposal submitted alongside this scheme (P2072.22). This provides high quality routes for pedestrians and cyclists. Access to play space, and planting within the public realm help to create a positive environment for children, carers, and staff using these routes.

#### Impact on the amenity of neighbouring land uses

- 10.26 London Plan Policy D6 Housing quality and standards states that buildings and structures should not cause unacceptable harm to the amenity of surrounding land and buildings in relation to privacy, overshadowing, wind and microclimate.
- 10.27 Policy 7 of the Local Plan requires all development to achieve a high standard of privacy and amenity, and sets out a number of criteria for the consideration of the same. In addition, development should be designed, orientated and positioned in such a way to minimise overlooking between dwellings. Policy 26 of the Local Plan requires all development to achieve a high standard of privacy and amenity, and sets out a number of criteria for the consideration of the same. In addition, development should be designed, orientated and positioned in such a way to minimise overlooking between dwellings.

## Effect on Homebase Retail Store

- 10.28 Part of the application site is within the ownership of the land associated with the retail store. The supporting documentation for this application shows there is an intention to develop the site. In the absence of adverse comments from the adjacent landowner it is recognised that the land to the north is intended to be developed in the future. Nevertheless, the presence of the proposed school would not necessarily effect the retail store itself, mainly of Davidson Way and part of the existing car park. Given access can still be obtained from the north it is considered unlikely the proposed school would have a significant effect to withhold permission for the development of the site.
- 10.29 Any future development proposal of the land to the north would have to be considered with the presence of the proposed school. An eventual design under a reserved matters application could be developed to ensure the land to the north is not prejudiced.

## Effect on 230 – 274 South Street

10.30 The row of Victorian houses sit in a prominent position on South Street which have been substantially extended over the course of time. Taking into account the rearward extensions, the properties still benefit from elongated rear gardens that face towards the application site and the wider masterplan area.

- 10.31 The average distance between the northeast boundary of the application site and the rear of South Street is circa 67 metres. There is significant separation, with a wooded area, River Rom channel and a set back of at least 8m of the proposed school to the River Rom. It is not considered that there would be any unacceptable impact in terms of overlooking or loss of privacy for these properties. Given the orientation and height of the building in relation to the intervening distance to the closest residential properties on South Street, it is considered that the proposed development would not result in any unacceptable loss of light or overshadowing in this regard. Submitted daylight sunlight studies demonstrate that no significant harm in terms of overshadowing would be caused as a result of the school proposal.
- 10.32 Taking into account the scale of the school proposal at 4 storeys, it's siting and the separation distance from neighbouring properties, it is considered that the development would not have an unreasonable impact on the residential amenity of neighbouring properties. In this respect, no objections are raised with regard to London Plan Policy D6, Local Plan Policy 29 or the NPPF.

## **Highway Matters and Sustainable Travel**

- 10.33 London Plan policy T4 states that 'when required in accordance with national or local guidance, transport assessments/statements should be submitted with developmentproposals to ensure that impacts on the capacity of the transport network (including impacts on pedestrians and the cycle network), at the local, network-wide and strategic level, are fully assessed. Transport assessments should focus on embedding the Healthy Streets Approach within, and in the vicinity of, new development. Travel Plans, Parking Design and Management Plans, Construction Logistics Plans and Delivery and Servicing Plans will be required having regard to Transport for London guidance'. Policies T2 and T5 relate to healthy streets, the provision of cycle and pedestrian friendly environments, whilst policy T6 relates to parking standards. Policies 23 and 24 seeks to 'secure enhancements to the capacity, accessibility and environmental quality of the transport network which reinforces the aims of London Plan Policy T4, which aims to contribute to modal shift togh the application of parking standards and implementation of a Travel Plan. These objectives are broadly consistent with a core principle of the NPPF that planning should seek to secure high quality design.
- 10.34 Policy 17 relates to education, with the following noted with regard to transport: -
  - "Development proposals for childcare facilities, primary and secondary schools and further or higher education facilities will be supported where it can be demonstrated that the proposal:
  - ii. Is located within the community it is intended to serve and is accessible bypublic transport, walking and cycling."
- 10.35 The applicant is aware that the Council have over the last few years been undertaking consultations and trials for several schools across the borough in regard to school street schemes in order to make it easier and safer for children to walk and cycle to school. The school street scheme proposes to restrict or close the roads to non-essential vehicles around the entrance to the school at opening and closing times. For these existing schools it is also the aim to reduce the number of journeys made to the school by car and improve air quality by reducing the level of pollution children are exposed to. These restrictions would not prevent residents and their visitors leaving the street during these times, as only access/waiting is restricted for the purpose of keeping the area free of traffic for children's health and safety.

#### Trip generation

- 10.36 The school will accommodate 400 pupils of primary age, it is intended to serve the wider masterplan development, with a small proportion coming from surrounding residential areas, all of which are expected, and will be encouraged to, arrive on foot, by cycle or public transport.
- 10.37 The transport statement supporting the application includes an assessment of the trip generation, which given the location of the school and the vast majority of the pupils coming from the adjacent housing developments the car journeys would be minimal with the number of trips largely on foot with a total 2way trip of 106 during the AM and 3 during the PM (as schools generally are closed to a pupils around 3.30 before the PM peak is calculated).
- 10.38 The submitted Transport Assessment has been reviewed by the TfL who indicates a net reduction in vehicle trips when compared to the existing vehicle trips recorded in the 2018 and 2022 traffic surveys. Given it is relatively car free and with the level of additional traffic generated by the proposed school it is considered the proposal would have negligible impact on the capacity of London Road and the surrounding road network.
- 10.39 Vehicular access to the school is proposed to be restricted to parents and carers to help discourage car use. The implementation of a school street to further restrict access to the wider area was discussed at PPA meetings and should be considered for implementation at Reserved Matters stages.

#### **Parking**

- 10.40 There are no specific car parking standards associated with a primary school within the London Plan. The proposed primary school includes one blue badge car parking spaces, given it is located within a PTAL area of 6a.
- 10.41 The applicant has provided an indicative option drawing showing that 3 spaces could be provided for use of the school in the masterplan area. Coupled with a planning condition for details of how deliveries and servicing would be undertaken ensures space for staff and deliveries to be made to the school. Furthermore, should staff drive there is the availability of nearby town centre parking.

#### Travel plan

10.42 An interim school travel plan has been submitted in support of this application. This has considered that the identified initiatives are targeted towards the travel patterns of staff and pupils, given that the scheme is car free. However, the Travel Plan will be updated to reflect the actual pupil and staff mode shares, along with suitable targets and actions. As such, a more detailed travel plan is to be secured via condition, requiring its submission and approval prior to first use of the new school building.

#### Cycle Parking

- 10.43 With regard to cycle parking, for primary and secondary schools, long-term parking should be provided at a rate of one space per eight FTE staff plus one space per eight students. A further one space per 100 students should be provided as short stay parking. Details of cycle parking can be secured alongside the submission of the reserved matters to ensure that the correct quantum is provided within the site and it is well integrated into the design of the scheme.
- 10.44 The Local Highway Authority raises no fundamental objection to the proposed development subject to the imposition of planning conditions requiring the prevention of water onto the

- highway, method of construction statement, management of street during construction until entering of a Section 38 Agreement. Conditions are proposed in this regard.
- 10.45 As such, the proposed development is not considered to result in an unacceptable highway impact, and will ensure appropriate provision to encourage sustainable modes of transport.

#### **Effect on Locally Listed heritage assets**

- 10.46 The proposed four-storey school building would appear in the backdrop of the locally listed Page Calnan Building at 222 South Street. However, the Council's Heritage consultant has advised that given the scale of the school building proposed this would not lead to considerable harm to the setting of the heritage asset.
- 10.47 Nos. 230 268 (Even) South Street have been locally listed for their architectural and historical value. The row of Victorian semi-detached dwelling houses in the 'Villa' style backs onto the River Rom and is within proximity and setting of the application site. The development may be visible from these locally listed buildings but it is unlikely that the proposed school buildings would feature in views of these within which they are appreciated. This is considered to not lead to considerable harm to the setting of the heritage asset.
- 10.48 The proposed development is in outline form, however, given the parameters are for the proposed school to be up to four storeys it is considered that there is sufficient information available to reach a view on whether the scale would affect the non-designated heritage asset.
- 10.49 As such it is considered the proposed maximum of four storeys is considered acceptable against Local Plan Policy 28 and the NPPF in respect of the effect on the non-designated heritage asset.

## **Sustainability and Energy Efficiency**

- 10.50 Paragraphs 155 158 of the NPPF relate to decentralised energy, renewable and low carbon energy. Chapter 9 of the London Plan contains a set of policies that require developments to make the fullest contribution to the mitigation of, and adaptation to, climate change, and to minimise carbon dioxide emissions. where the residential element of the application achieves at least a 35 per cent reduction in regulated carbon dioxide emissions beyond Part L Building Residential development should achieve 10 per cent, and non-residential development should achieve 15 per cent through energy efficiency measures. Specifically, Policy SI2 sets out an energy hierarchy for assessing applications, as set out below:
  - 1) Be lean: use less energy
  - 2) Be clean: supply energy efficiently
  - 3) Be green: use renewable energy
- 10.51 The applicant has submitted a Sustainability and Energy Report which covers the school site and the wider masterplan area that details the likely energy demands of the proposed development and proposed energy supply measures. The Statement appraises policy and reviews project specific targets in relation to matters such as energy, water, resource conservation, waste management, biodiversity and pollution control.
- 10.52 The Energy Strategy sets out the following approaches to be taken to achieve the London Plan CO2 target reduction, Be Lean, Be Clean and Be Green.
- 10.53 A detailed design will be necessary to demonstrate that the proposed development will achieve the overall carbon dioxide reduction, it is anticipated that through the above measures

- the proposal will achieve an overall CO2 reduction of 48% across domestic and non-domestic uses.
- 10.54 The energy report sets out that an overall 48% reduction in regulated CO2 emissions, predicted would be achieved onsite across domestic (50%) and non-domestic uses (25%). In conclusion, the development would accord with development plan policies. To ensure compliance with these standards, a condition is attached requiring a post occupation assessment of energy ratings, demonstrating compliance with the above policies.

## **Ecology and Biodiversity**

- 10.55 Havering Local Plan Policy 30 states that the Council will protect and enhance the Borough's natural environment and seek to increase the quantity and quality of biodiversity by ensuring developers demonstrate that the impact of proposals on protected sites and species have been fully assessed when development has the potential to impact on such sites or species.
- 10.56 The application is accompanied by an Environmental Statement (ES), which includes consideration of the ecological and biodiversity interests on the site and on the masterplan site. Whilst the proposal does not appear to affect any nationally designated geological or ecological sites or landscapes or have significant impacts on the protection of soils, it is important that the enhancements proposed for the site are maximised in terms of their benefit for biodiversity. Consideration should be given to wildlife friendly landscaping which integrates the school site and masterplan site to the south given they are intrinsically linked to help enhance the ecological biodiversity of the site. Consideration should also be given to the incorporation of bat boxes and species specific bird boxes on or built into the fabric of new buildings.
- 10.57 Place Services (Ecology Consultant) is satisfied that there sufficient ecological information available for determination of this application. This provides certainty of the likely impacts on designated sites, protected and priority species & habitats and, with appropriate mitigation measures secured, the development can be made acceptable.
- 10.58 Biodiversity enhancements, including for the River Rom, have been recommended to secure net gains for biodiversity, as outlined under Paragraph 174d of the National Planning Policy Framework (2023). The Biodiversity Net Gain Technical Note across both sites indicate that the proposal as submitted resulted in a gain of 6.13 habitat units (60.71% increase), a gain of 0.31 in hedgerow units (73.79% increase) and deliver 2.7 River Units offsite. The scheme has changed since these calculations were undertaken.

#### **Urban Green Factor**

10.59 Policy G5 of the London Plan sets an Urban Greening Factor (UGF) target score of 0.4 for residential and 0.3 for commercial. It is considered in this instance a 0.3 UGF target would be in the spirit of Policy G5. It has been shown that 0.33 UGF could be achieved within the site through a range of urban greening measures, including tree planting, green roof and wall.

## Flood Risk and Drainage

10.60 Guidance under the NPPF seeks to safely manage residual risk including by emergency planning and give priority to the use of sustainable drainage systems. London Plan Policy SI12 states that Development proposals should ensure that flood risk is minimised and mitigated while Policy SI13 outlines that Development proposals should aim to achieve greenfield runoff rates and ensure that surface water run-off is managed as close to its source as possible. Local Plan Policy 32 will support development that seeks to avoid flood risk to people and

- property and manages residual risk by applying the Sequential Test and, if necessary, the Exception Test as set out in the NPPF.
- 10.61 Whilst the wider application site includes the river Rom on its eastern boundary, which is within Flood Zones 2 and 3, the area where the school is located is within Flood Zone 1 and therefore at low risk of flooding. In respect to surface water flooding the school site is also at low risk. However, to ensure a precautionary approach the proposed school building would be nominally raised above ground levels to afford protection in event that 'medium risk' is exceeded. The proposed surface water strategy for the Site has been developed to utilise sustainable drainage systems (SUDs) to attenuate surface water at source and reduce the risk of downstream flooding as far as possible. To mitigate the risk of flooding from surface water and anticipated effects of climate change, the Development will incorporate SUDS to manage storm water and reduce pre-development discharge rates. The surface water will be attenuated through geocellular storage before being filtered into the River Rom.
- 10.62 Overall, it is considered that the proposed SUDS measures are satisfactory and these are to be secured via condition. As such, it is considered that the proposal would not increase flood risk and therefore accords with policies of the London Plan, SI12 and SI13 of the London Plan and Local Plan Policy 32.

#### **Environmental Issues**

#### Air Quality

- 10.63 Paragraph 186 of the National Planning Policy Framework and The London Plan policies S11, S13, T61 seeks to ensure that development proposals minimise increased exposure to existing poor air quality and make provision to address local problems of air quality, particularly within air quality management areas. Where the development is likely to be used by large numbers of people vulnerable to poor air quality (such as children or older people). Development proposals should be at least air quality neutral and should not lead to further deterioration of existing poor air quality. Havering Local Plan Policy 33 reiterates the importance in improving air quality by supporting development which is at least air quality neutral, optimises the use of green infrastructure, delivers measures to support active travel to reduce emissions meets the targets for carbon dioxide reduction in the London Plan and minimises emissions from construction.
- 10.64 The proposed development is located within an area of poor air quality which suffers from high concentrations of nitrogen dioxide. Therefore it has been designated as an Air Quality Management Area (AQMA). The application is supported by an air quality impact assessment which identifies that the main likely effects on local air quality during demolition and construction relate to dust and to exhaust emissions from construction vehicles. During operation it is considered unlikely there would be a significant effect to air quality from vehicle movements and have projected 730 vehicle movements for the school annually which is well below the transport emission benchmark (approx. 159k on the basis of the proposed floor space) given its high PTAL rating.
- 10.65 To safeguard against additional unnecessary impacts to air quality, conditions are recommended to mitigate future impacts during the construction and operational phases of the development, including details to protect the internal air quality of the buildings to accord with Policy 33 of the Local Plan.

## **Noise**

10.66 London Plan policies D13 and D14 that that new noise and other nuisance-generating development proposed close to residential and other noise-sensitive uses should put in place

- measures to mitigate and manage noise impacts for neighbouring residents and businesses. Havering Local Plan Policy 7 echoes this approach by advocating that developments do not result in unacceptable level of noise, vibration and disturbance.
- 10.67 Noise and Vibration was considered in the ES. Potential impacts throughout the demolition and construction stage were anticipated to include the noise and vibration due to demolition and construction works activities and noise from Heavy Goods Vehicles (HGV) movements along the local road network. It is considered given the urban context there would be a level of noise and vibration associated with the construction phase of the development. However, through appropriate planning conditions the effect can be minimised to an acceptable level and given it relates to the construction would be relatively short lived.
- 10.68 In respect of the operation phase noise could arise from the building, the introduction of fixed plant and building services, use of the building and associated outdoor spaces and changes to road traffic noise levels along the local road network.
- 10.69 It is considered using a combination of the results of digital noise modelling and glazing and ventilation strategies for the School Development to accompany a reserved matters application could mitigate the emission of external noise and achieve the indoor ambient noise guidance levels in BS 8233, ProPG, and BB93 and to confirm the suitability of the site for school occupation.
- 10.70 In regard to road traffic noise levels along the local road network during the operation phase the ES considered the effect to have a negligible effect. It is noted that the site achieves a PTAL rating of 6 and is well connected to means of public transport reducing the need for individual car travel. In combination with the masterplan area it is acknowledge that traffic generation will be significantly less than the current site which inevitably would see a reduction of noise generated by traffic. Therefore given the school would be closely guided by a travel plan promoting active travel and is close to areas of residential areas levels of traffic would be discouraged which result in the lower level of noise expected.
- 10.71 Based on the above and with the suggested mitigation measures in place, it is considered that the proposed development would accord with national, regional and local planning policy 34 in relation to noise.

#### Contaminated Land

- 10.72 A Phase I Geo-Environmental Site Investigation report has been submitted as part of the application submission. The submitted report has identified a number of potential pollutants that may be active upon development of the site. These are predominantly associated with the site's historical and current commercial use. Made ground is also likely beneath the site any contaminant linkages that require further investigation or remediation.
- 10.73 The Council's Environment Health Officer has recommended that the submission of a Phase II site investigation and if containments found a Phase III report followed by a verification report would ensure that risk of contamination is appropriately mitigated which would accord with Havering Local Plan Policy 34 and the NPPF.

## **Sustainable Waste Management**

10.74 London Plan Policy SI7 seeks to minimise waste and encourage the reuse of and reduction in the use of materials. The Mayor seeks to ensure that there is zero biodegradable or recyclable waste to landfill by 2026 and meet or exceed the municipal waste recycling target of 65 per cent by 2030; and achieving a minimum of 95% reuse/recycling/recovery rate for construction and demolition waste. Policy 35 requires all major development proposals must be

accompanied by a Waste Management Plan which demonstrates how the criteria set out below will be achieved:

- i. Provide adequate internal storage space within their premises to enable the occupiers to separate, store and recycle their waste;
- ii. Provide adequate, secure, external or communal storage facilities on site which allow for the separate storage and collection of waste, reusable items, recyclable materials and compostable waste;
- iii. Include on-site waste management, which minimises the need for waste transfer, where it is feasible to do so:
- iv. Allow for convenient and safe access to manage waste, including for older persons or persons with disabilities;
- v. Allow for convenient and safe access for waste collection services:
- vi. Implements high quality design solutions to minimise the adverse visual impact of waste facilities onsite:
- vii. Enable waste from mixed-use schemes to be segregated in separate secured areas; and viii. Provide innovative solutions to reduce waste at source.
- 10.75 A Waste Management Strategy has been submitted with the application that anticipates waste from the school would be accommodated with a total of 13 no. 240 litre bins for refuse, recycling and food waste on the basis of 420 pupils. Although waste store servicing would be developed in the subsequent design stages it is anticipated that collections would principally be made from the street. It has been identified that the refuse store would be located on the northern edge of the building to provide direct access from the loading bay, which is located near to the kitchen and dining areas on the ground floor.
- 10.76 Overall, it is considered that the proposed development will provide a suitable waste strategy that meets the requirements of the London and Local Plans. It is considered expedient to secure the details of refuse storage and collection by planning condition to ensure it aligns with the wider masterplan development and that it remains satisfactory against the London and Local Plan policy.

#### **Accessibility and Inclusivity**

- 10.77 Policy S3 and D5 of the London Plan requires that all new development achieves the highest standards of accessibility and inclusive design.
- 10.78 With regard to this application the D&A Statement advocates that inclusive design is at the heart of the proposal and the details submitted with the application demonstrate that the development could meet the above requirements. As this is an outline application, full details of site levels and design of the school building is not before the Council for consideration at this stage. However, it is anticipated that accessible site levels for the public realm and access to the school building should be able to be created and a condition is therefore recommended to ensure that an accessibility scheme is provided with the reserved matters application.

#### **Secure by Design**

10.79 Policy D11 of the London Plan states that Development proposals should maximise building resilience and minimise potential physical risks, including those arising as a result of extreme weather fire, flood and related hazards. Development should include measures to design out crime that – in proportion to the risk – deter terrorism, assist in the detection of terrorist activity and help mitigate its effects. These measures should be considered at the start of the design process to ensure they are inclusive and aesthetically integrated into the development and the wider area. The above mentioned policy piece together reasoned criteria's for applicants to adopt the principles and practices of Secure By Design (SBD). More detail on the

implementation of the above policy is provided from LBH's SPD on 'Designing Safer Places' 2010, this document which forms part of Havering's Local Plan was produced to ensure the adequate safety of users and occupiers by setting out clear advice and guidance on how these objectives may be achieved and is therefore material to decisions on planning applications.

- 10.80 The submitted Design and Access Statement and design code has incorporate secured by design principles to ensure that spaces are visually open, direct, well used and well lit surrounding the school. The principles have been applied to the wider site to ensure the school site appropriately assimilates with the wider masterplan site.
- 10.81 The Designing Out Crime Officer has raised no fundamental objection to the proposal subject to condition.

## Archaeology

10.82 The site is within an Archaeological Priority area and there is the potential for remains, as such a condition would be attached to any permission for a 'written scheme of investigation' to be undertaken prior to commencement of any development, this would be secured by way of condition.

## **Other Planning Issues**

## Financial and Other Mitigation

10.83 Due to the nature of use (education), the Havering Council's Community Infrastructure Levy is not applicable.

#### Equalities

- 10.84 The Equality Act 2010 provides that in exercising its functions (which includes its role as Local Planning Authority), the Council as a public authority shall amongst other duties have regard to the need to:
  - Eliminate discrimination, harassment, victimisation and any other conduct that is prohibited under the Act:
  - Advance equality of opportunity between persons who share a relevant protected characteristic and persons who do not share it; and
  - Foster good relations between persons who share a relevant protected characteristic and persons who do not share it.
- 10.85 The proposal is primarily for use by children with a wide range of needs for their education and wellbeing. The proposal provides facilities/benefits for this group in particular.

#### 11.0 Conclusion

- 11.1 The proposed school would be linked with the wider development of the Seedbed Centre and Rom Valley Way Retail Park. As such the proposed two form primary school being located adjacent to the proposed new residential development and close to existing residential areas will provide the facilities to meet an identified local educational need.
- 11.2 The outline application is submitted with all matters reserved for future determination; the detailed design, layout and elevational form of buildings is not before the Council. However this application has been supported by a detailed Design and Access Statement with a Design code that is considered to represent a high quality design could be achieved and that the

- height and massing of the scheme would be acceptable in its locality.
- 11.3 It is considered the proposed development will not result in an unacceptable highway impacts, and will ensure appropriate provision to encourage sustainable modes of transport.
- 11.4 Taking into account the scale of the school proposal at 4 storeys, it's siting and the separation distance from neighbouring properties, it is considered that the development would not have an unreasonable impact on the residential amenity of neighbouring properties.
- 11.5 To ensure compliance with reductions in CO2 emissions, a condition is attached requiring a post occupation assessment of energy ratings, demonstrating compliance with the above policies.
- 11.6 The application has shown that an acceptable urban greening factor and drainage of the site can be satisfactorily achieved with the details secured by planning condition.
- 11.7 It is therefore considered an appropriate form of development and is recommended that planning permission be granted.
- 11.8 The decision to grant planning permission has been taken having regard to the National Planning Policy Framework (2023), the policies of The London Plan (2021) and Havering Local Plan 2021, having regards to all relevant material considerations and any comments received in response to publicity and consultation.

